





# BUSCONNECTS DUBLIN CORE BUS CORRIDORS INFRASTRUCTURE WORKS

## BALLYMUN / FINGLAS TO CITY CENTRE CORE BUS CORRIDOR SCHEME

#### MAINLINE SIDE ROAD PLAN AND PROFILE

### DRAWING SERIES NUMBER(S)

BCIDD-ROT-GEO\_IX-0304\_ML\_00-DR-CR-0001

BCIDD-ROT-GEO\_KP-0304\_ML\_00-DR-CR-0001

BCIDD-ROT-GEO\_HV-0304\_SR\_00-DR-CR-0001 to 0004

BCIDD-ROT-GEO\_HV-0304\_ML\_00-DR-CR-0001 to 0031

#### DRAWING SERIES DESCRIPTION

BALLYMUN / FINGLAS TO CITY CENTRE CORE BUS CORRIDOR SCHEME. MAINLINE SIDE ROAD PLAN AND PROFILE. COVER SHEET

BALLYMUN / FINGLAS TO CITY CENTRE CORE BUS CORRIDOR SCHEME. MAINLINE SIDE ROAD PLAN AND PROFILE. KEY PLAN

BALLYMUN / FINGLAS TO CITY CENTRE CORE BUS CORRIDOR SCHEME. MAINLINE ROAD PLAN AND PROFILE. DRAWINGS.

BALLYMUN / FINGLAS TO CITY CENTRE CORE BUS CORRIDOR SCHEME. SIDE ROAD PLAN AND PROFILE. DRAWINGS.

© National Transport Authority (NTA) 2022. This drawing is confidential and the copyright in it is owned by NTA. This drawing must not be either loaned, copied or otherwise reproduced in whole or in part or used for any purpose without the prior permission of NTA.

(OSGM15) Malin Head. All Co-ordinates are in Irish

This drawing is to be used for the design element identified in the titlebox. Other information shown is to be considered indicative only. The drawing is to be read in conjunction with all other relevant design drawings. O.S. data used for plans are printed under © Ordnance Survey Ireland Government of Ireland. All rights reserved. Licence Number 2022/OSi\_NMA\_180 National Transport Authority. All elevations are in metres and relate to OSi Geoid Model

Transverse Mercator Grid (ITM) as defined by OSi active local e. GPS station. d. Information concerning the position of apparatus shown on this drawing is based on drawings supplied by the utility owners and/or the utility works contractor, whilst every care has been taken in the preparation of this drawing, positions should be taken as approximate and are intended for general guidance

are hereby expressly disclaimed.

only and no representation is made by the NTA as to the accuracy, completeness, sufficiency or otherwise of this drawing and the position of the apparatus. The information contained herein does not purport to be comprehensive or final as the apparatus is subject to being altered and/or superceded. Recipients should not rely on this information. Any liabilities

The information contained herein has been provided by the NTA but does not purport to be comprehensive or final. Recipients should not rely on the information. Neither the NTA nor any of its directors, officers, employees, agents, stakeholders or advisers make any representation or warranty as to, or accept any liability or responsibility in relation to, the adequacy, accuracy, reasonableness or completeness of the information provided as part of this document or any matter on which the information is based (including but not limited to loss or damage arising as a result of reliance by recipients on the information or any part of it). Any liabilities are hereby



Drn Chk'd App'd Description M01 | 13/05/2022 | NCI | EFD | SMG ISSUE FOR PHASE 4: PLANNING



13/05/2022



Checked

EFD

Approved

**BUSCONNECTS DUBLIN CORE BUS CORRIDORS INFRASTRUCTURE WORKS** 

BALLYMUN / FINGLAS TO CITY CENTRE CORE BUS CORRIDOR SCHEME MAINLINE SIDE ROAD PLAN AND PROFILE COVER SHEET

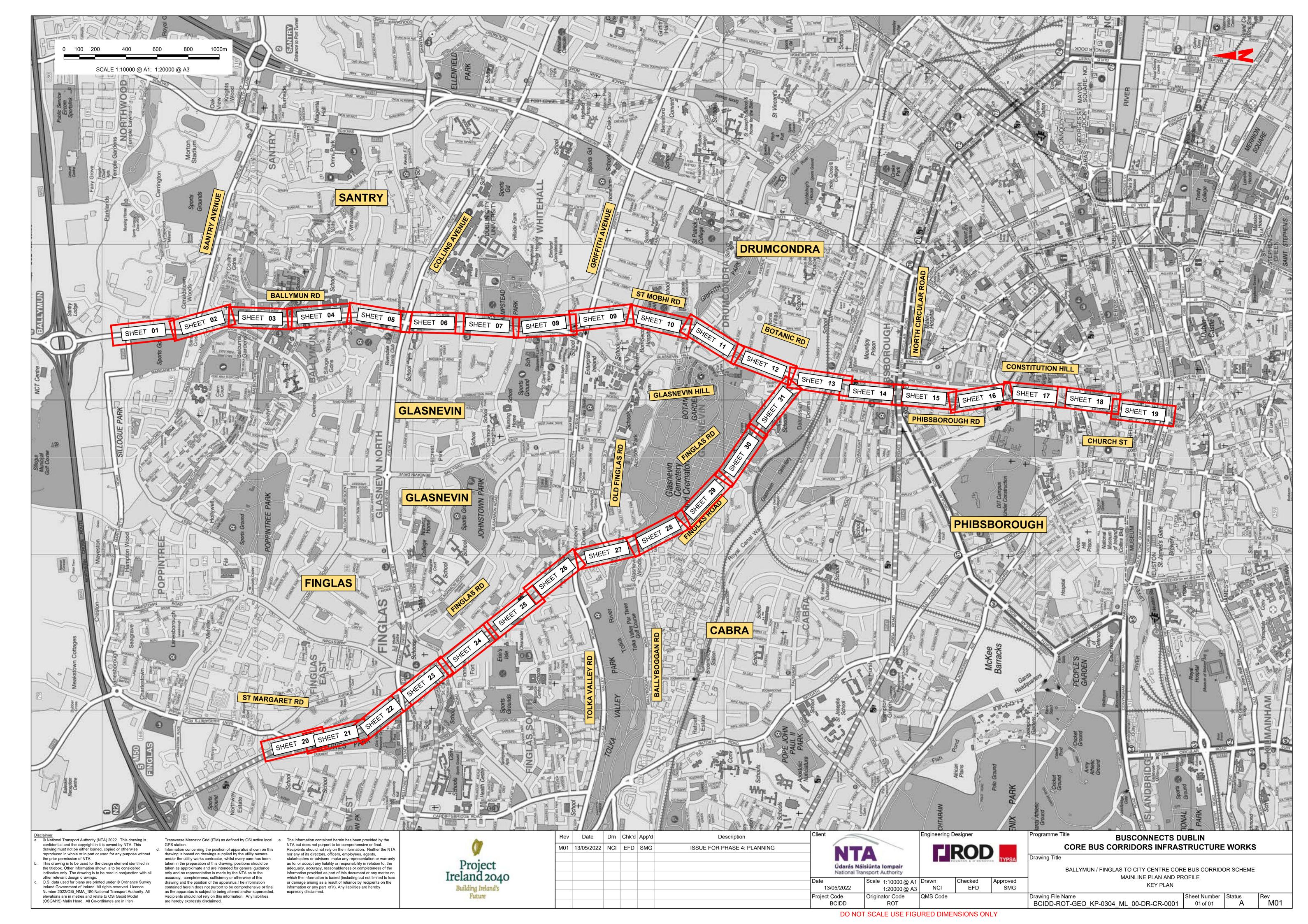
BCIDD-ROT-GEO IX-0304 ML 00-DR-CR-0001

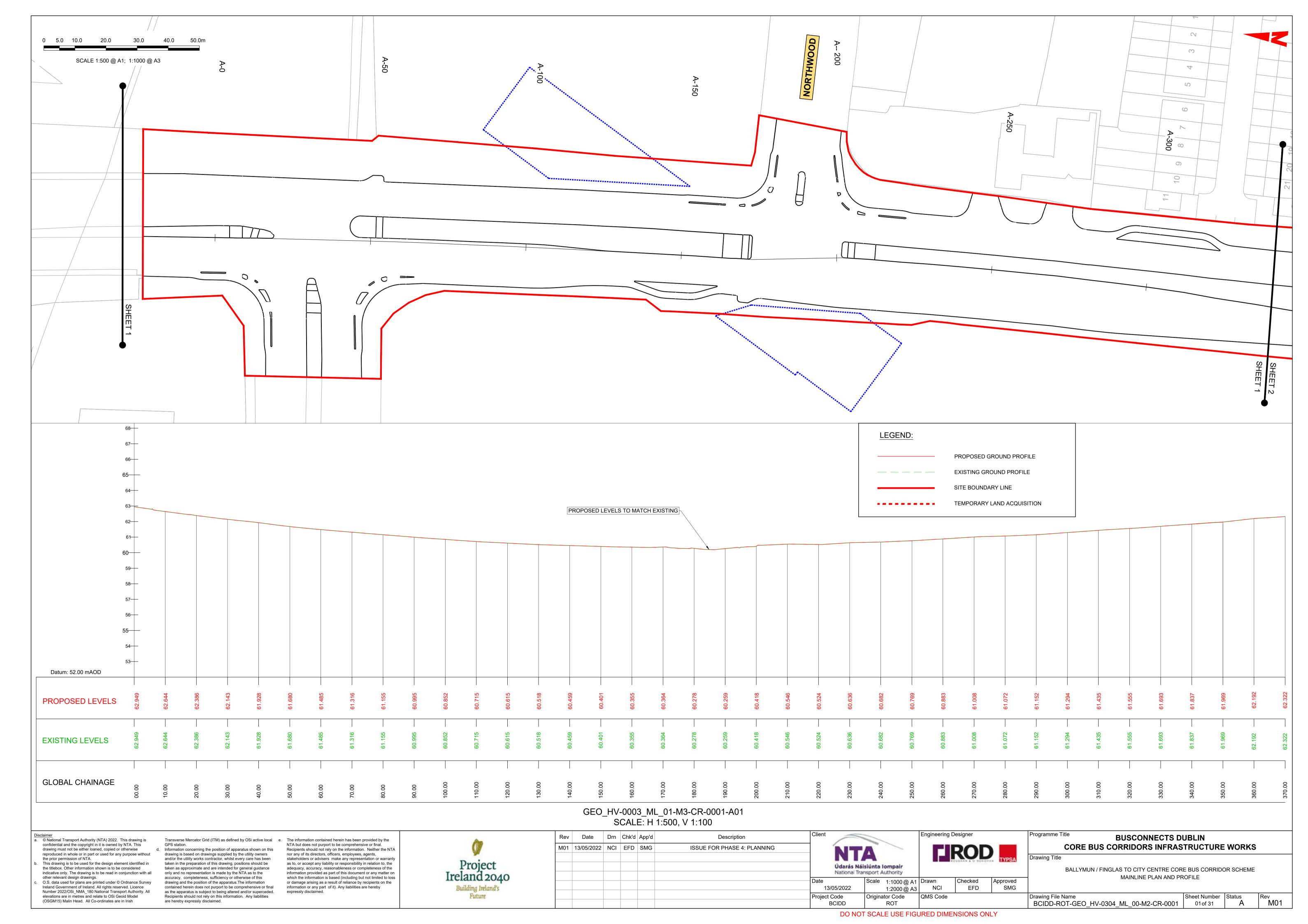
1:20000 @ A3

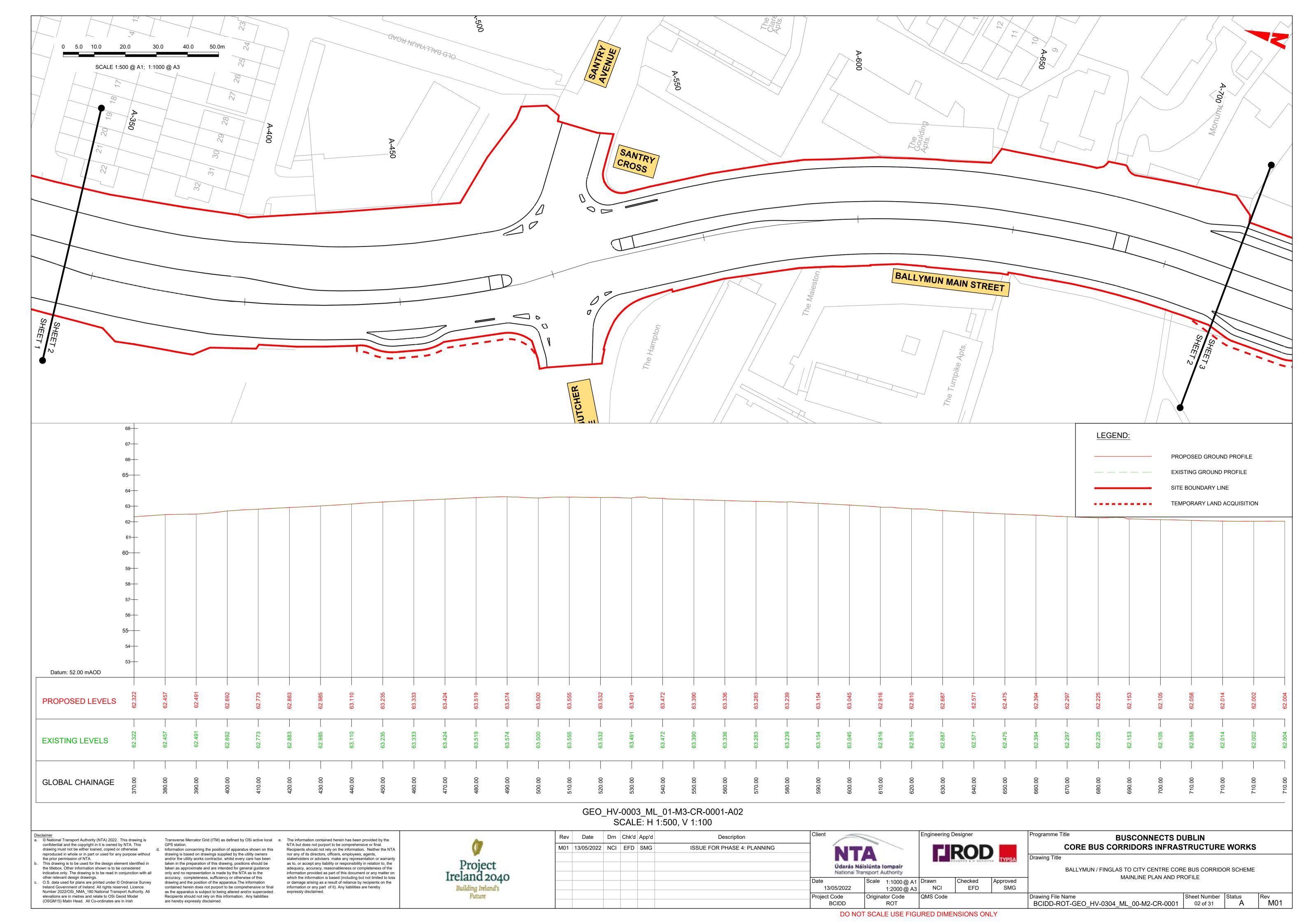
Originator Code

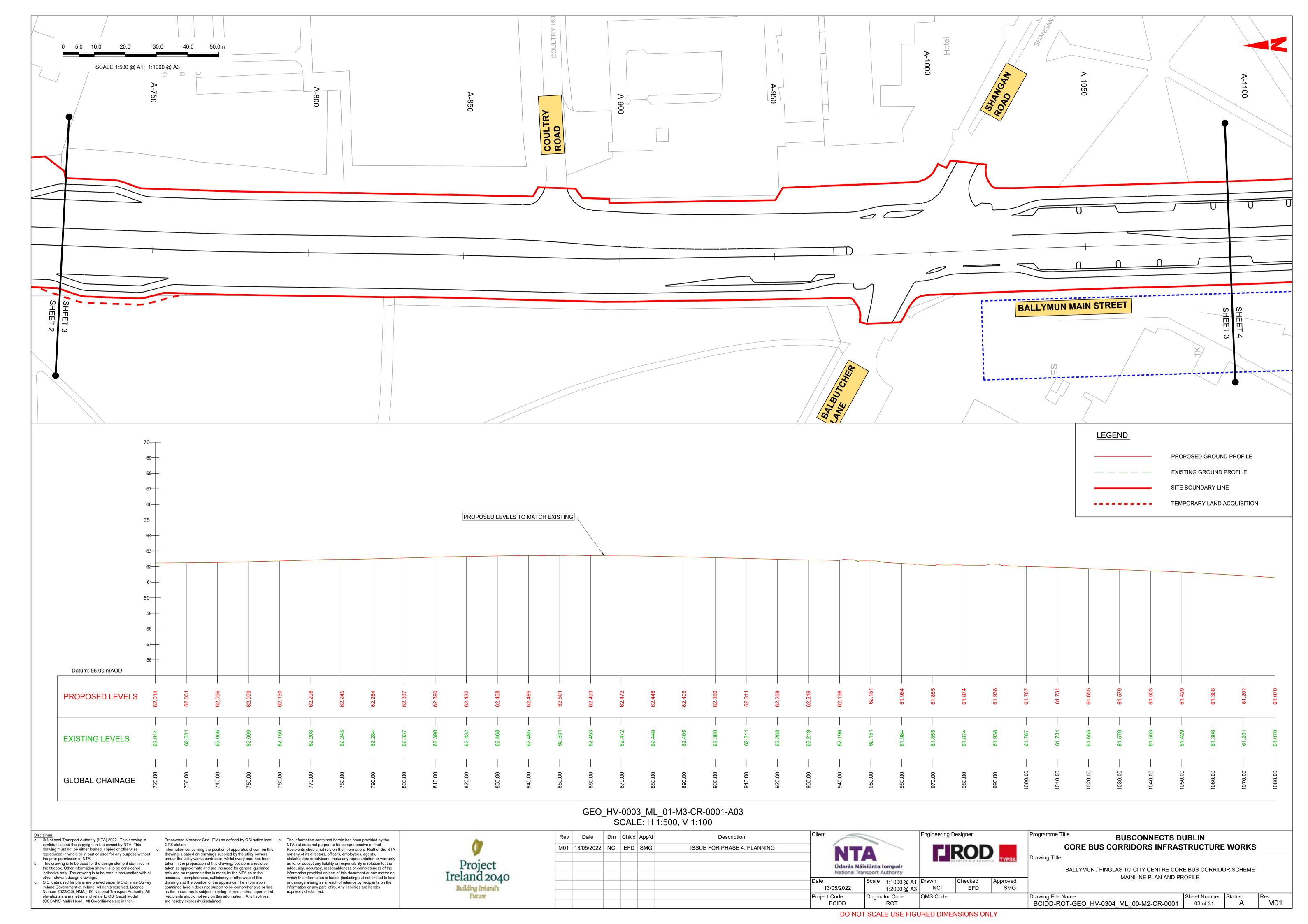
NCI

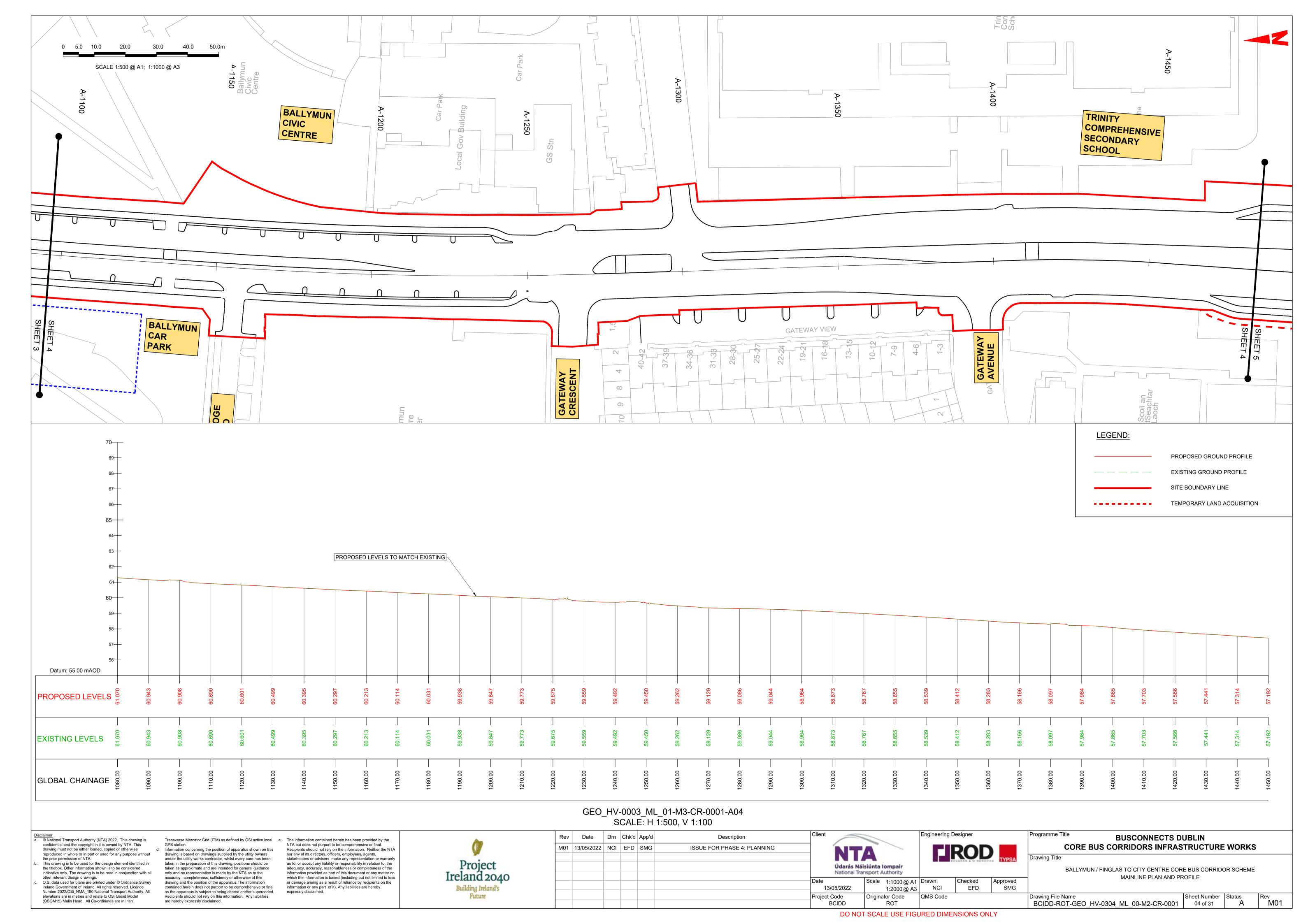
QMS Code

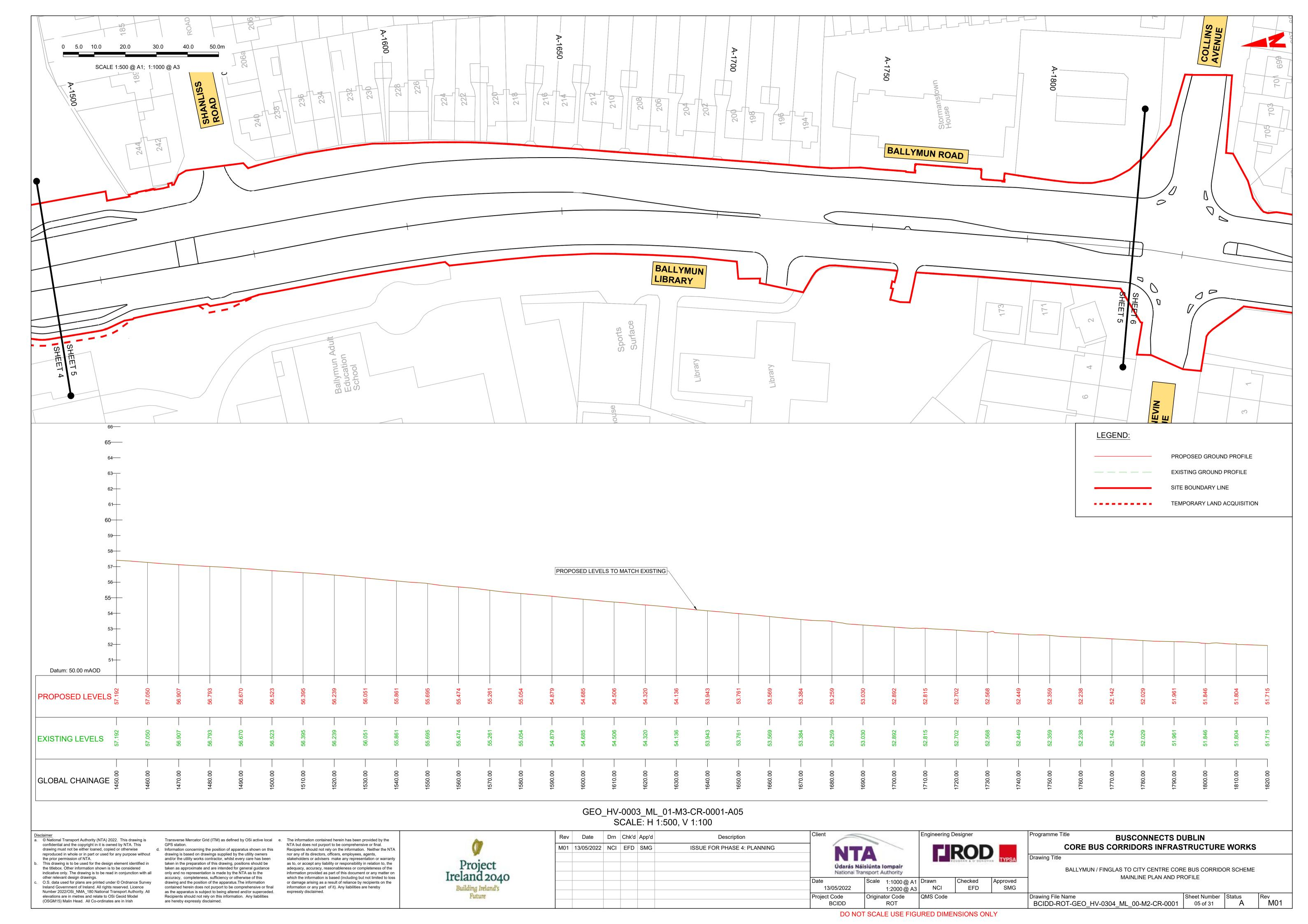


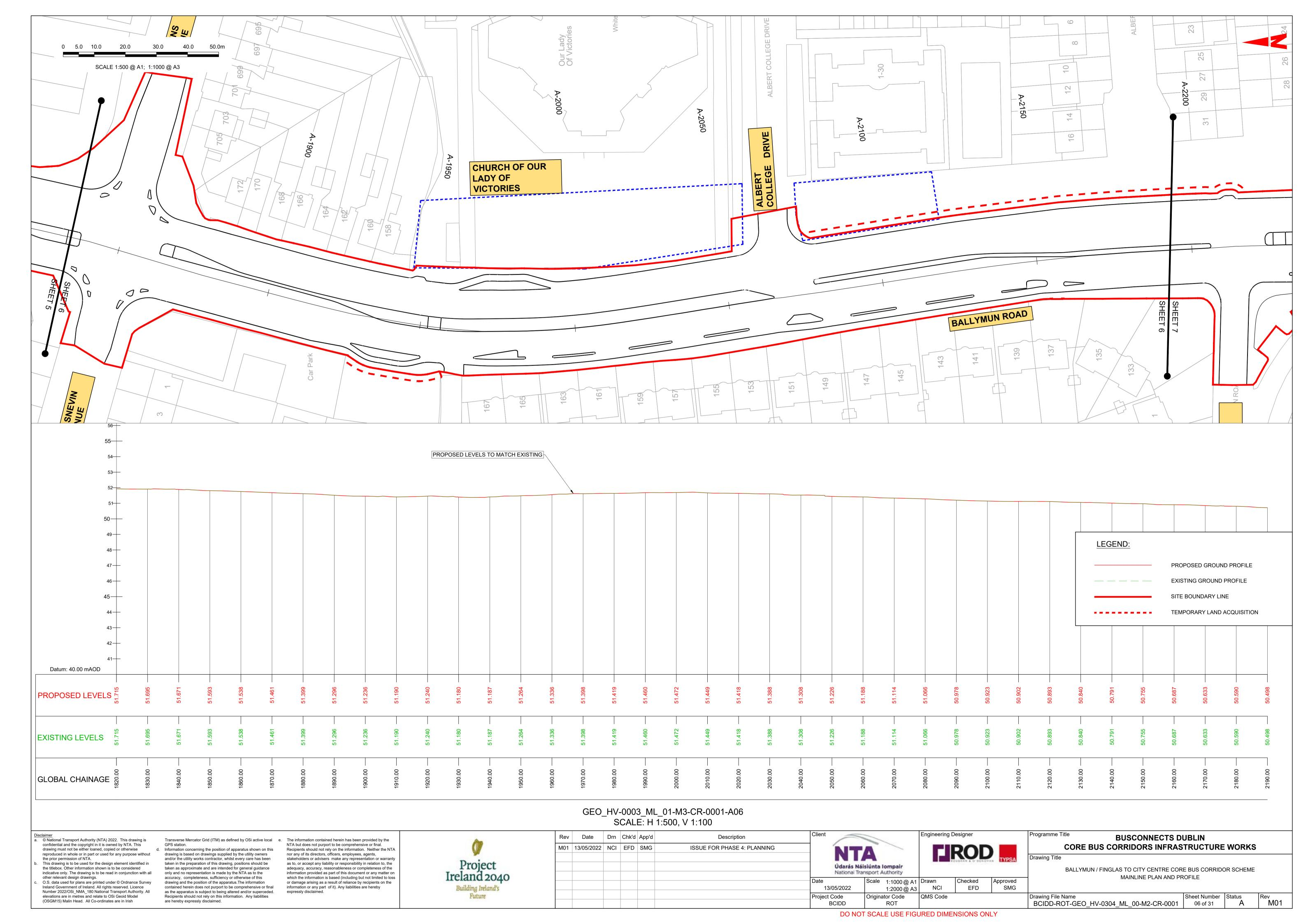


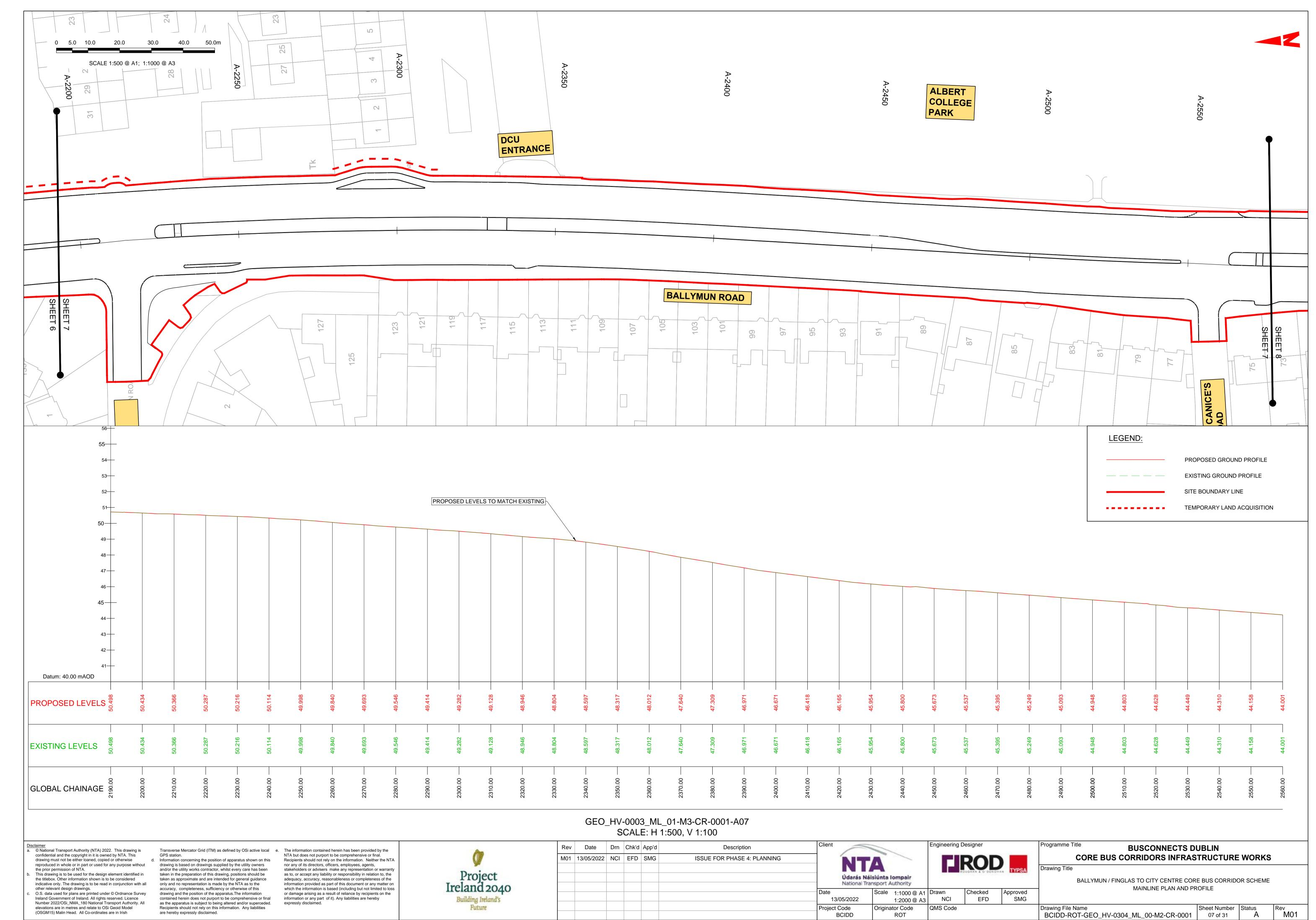


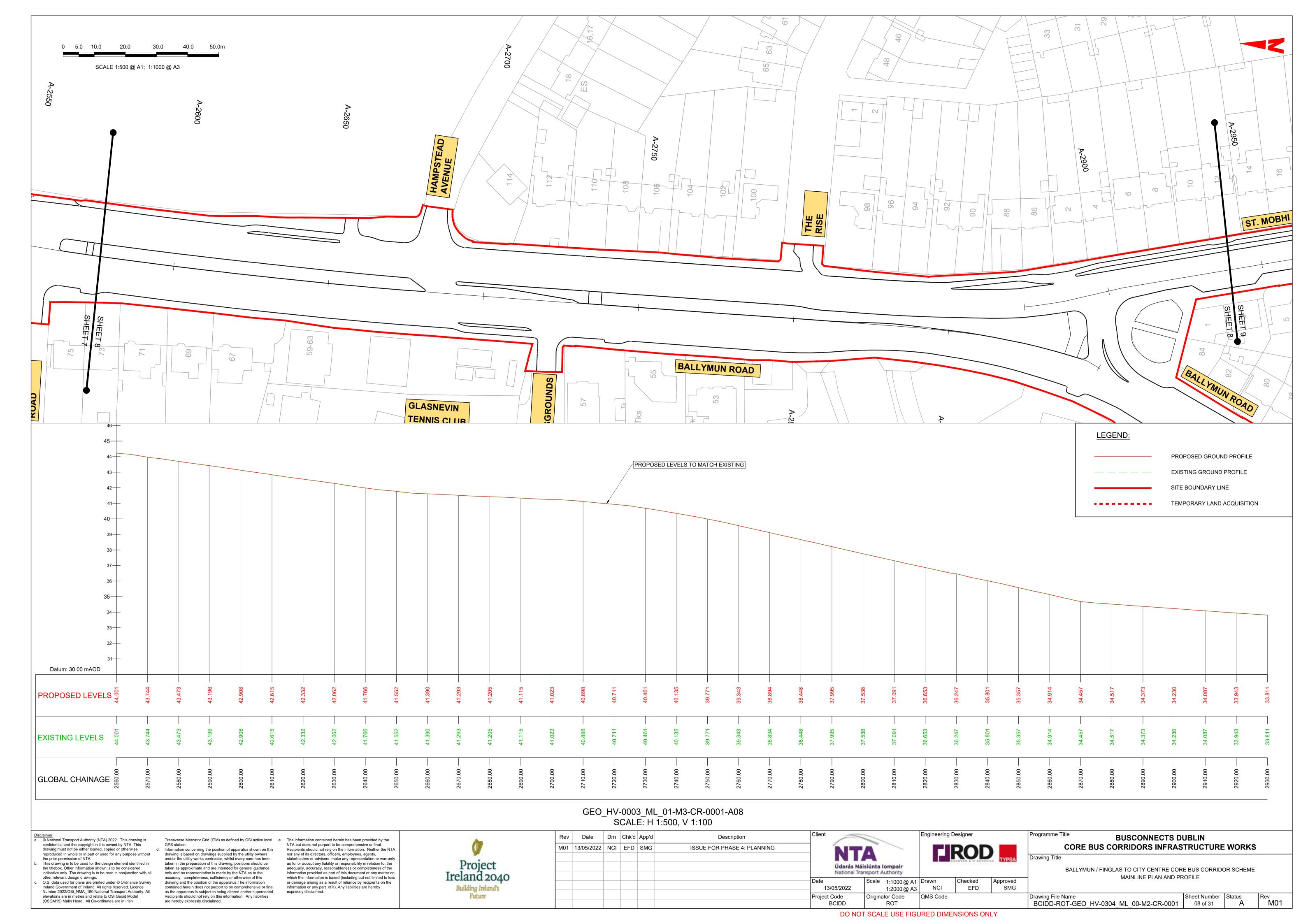


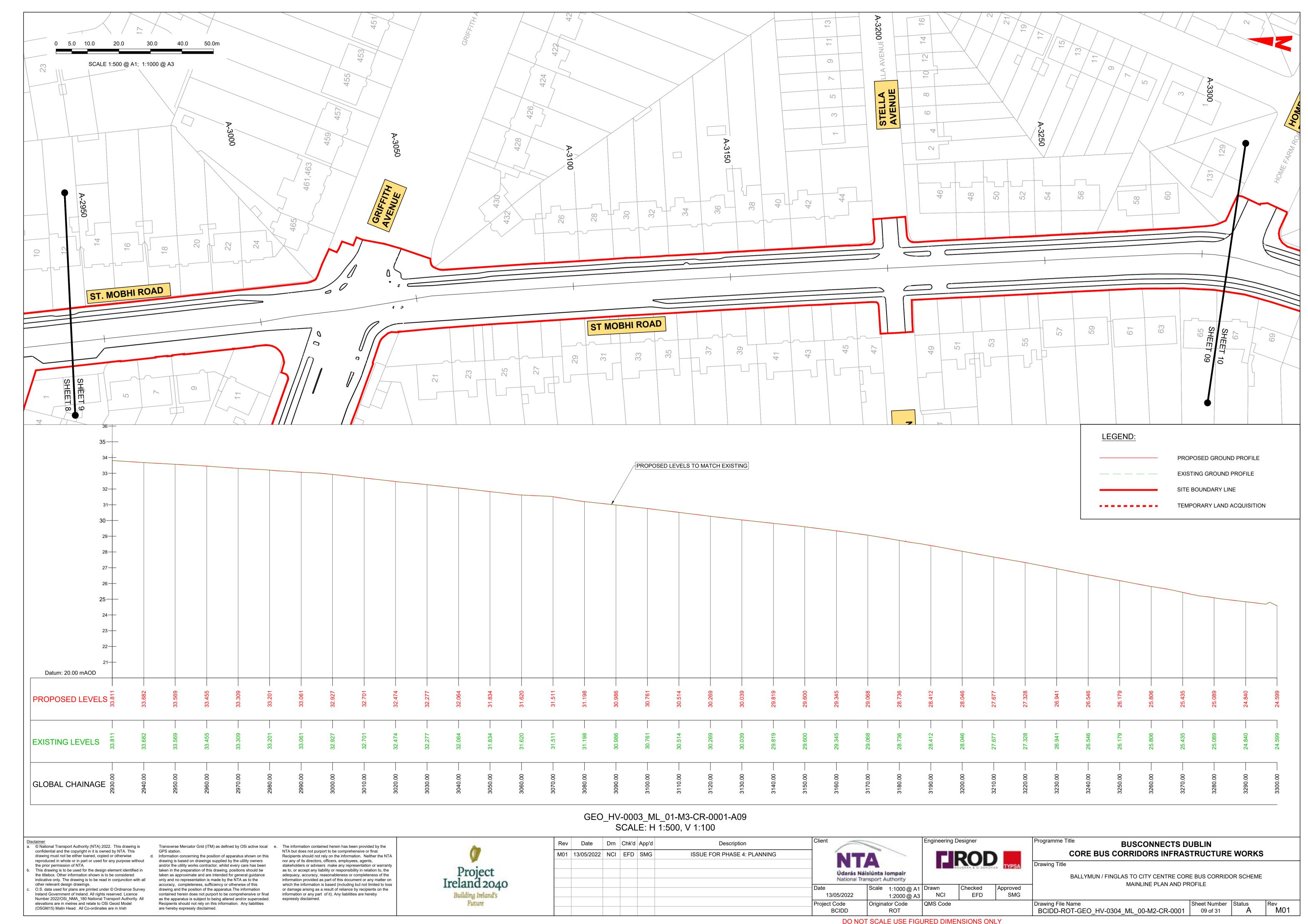


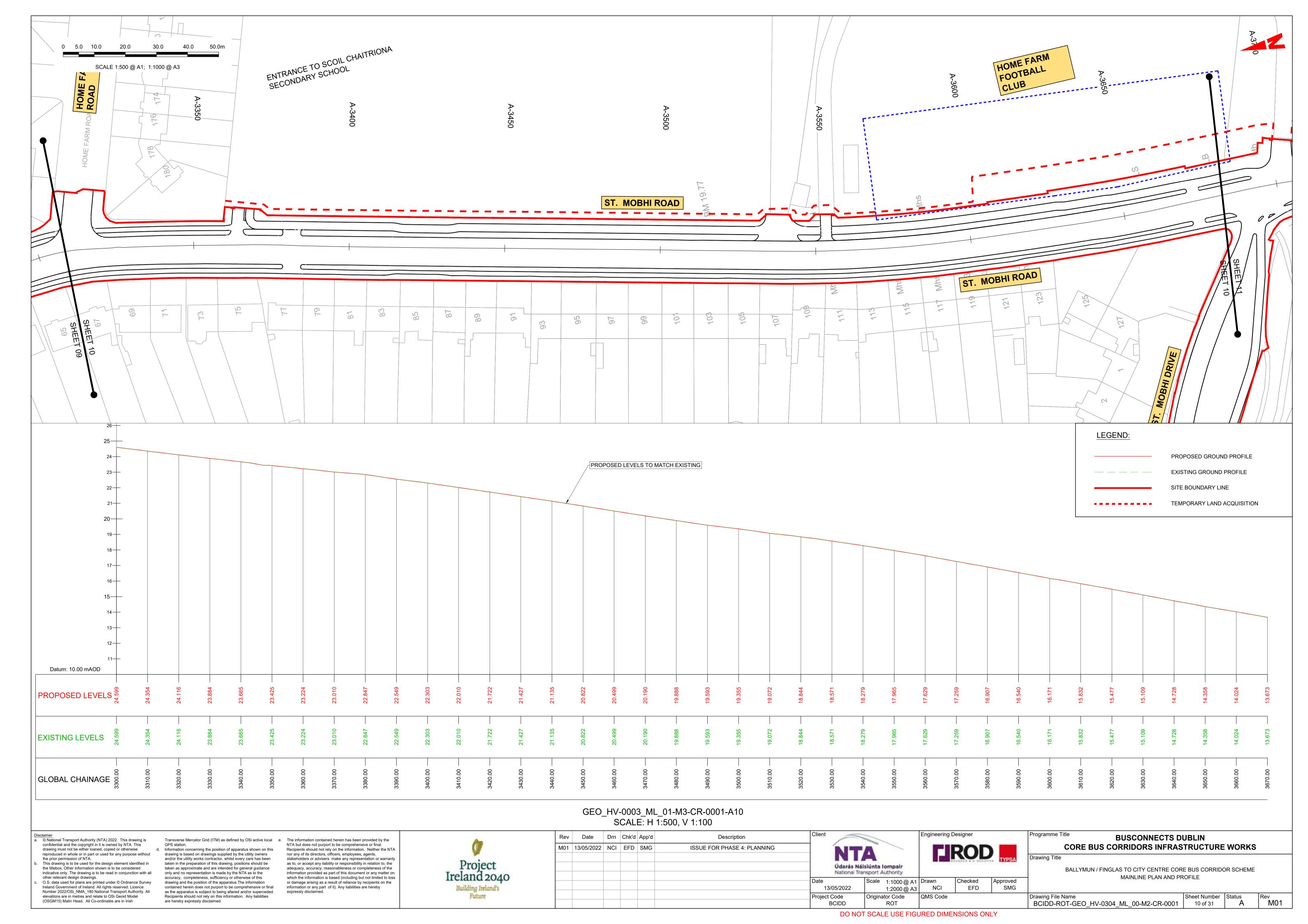


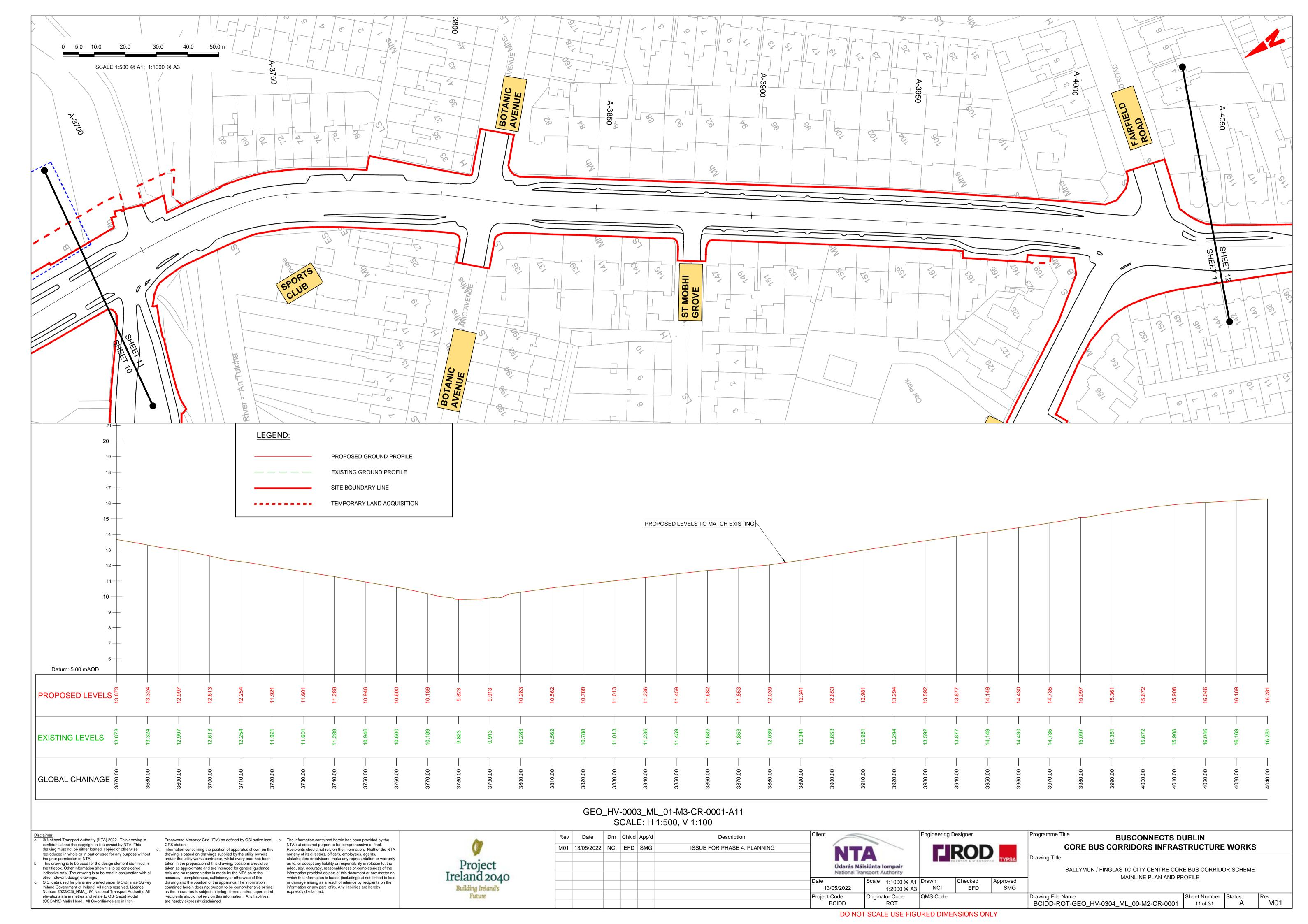


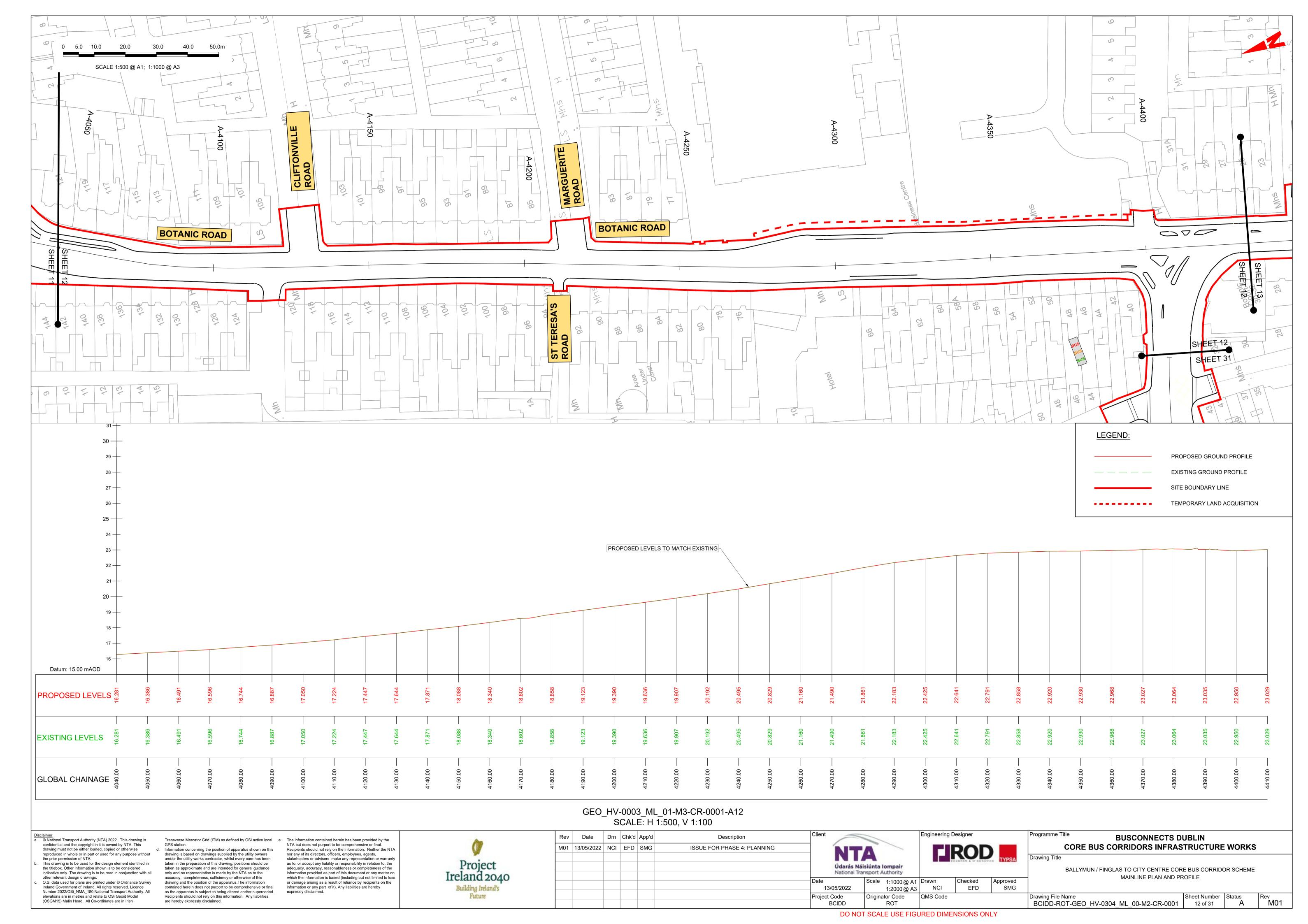


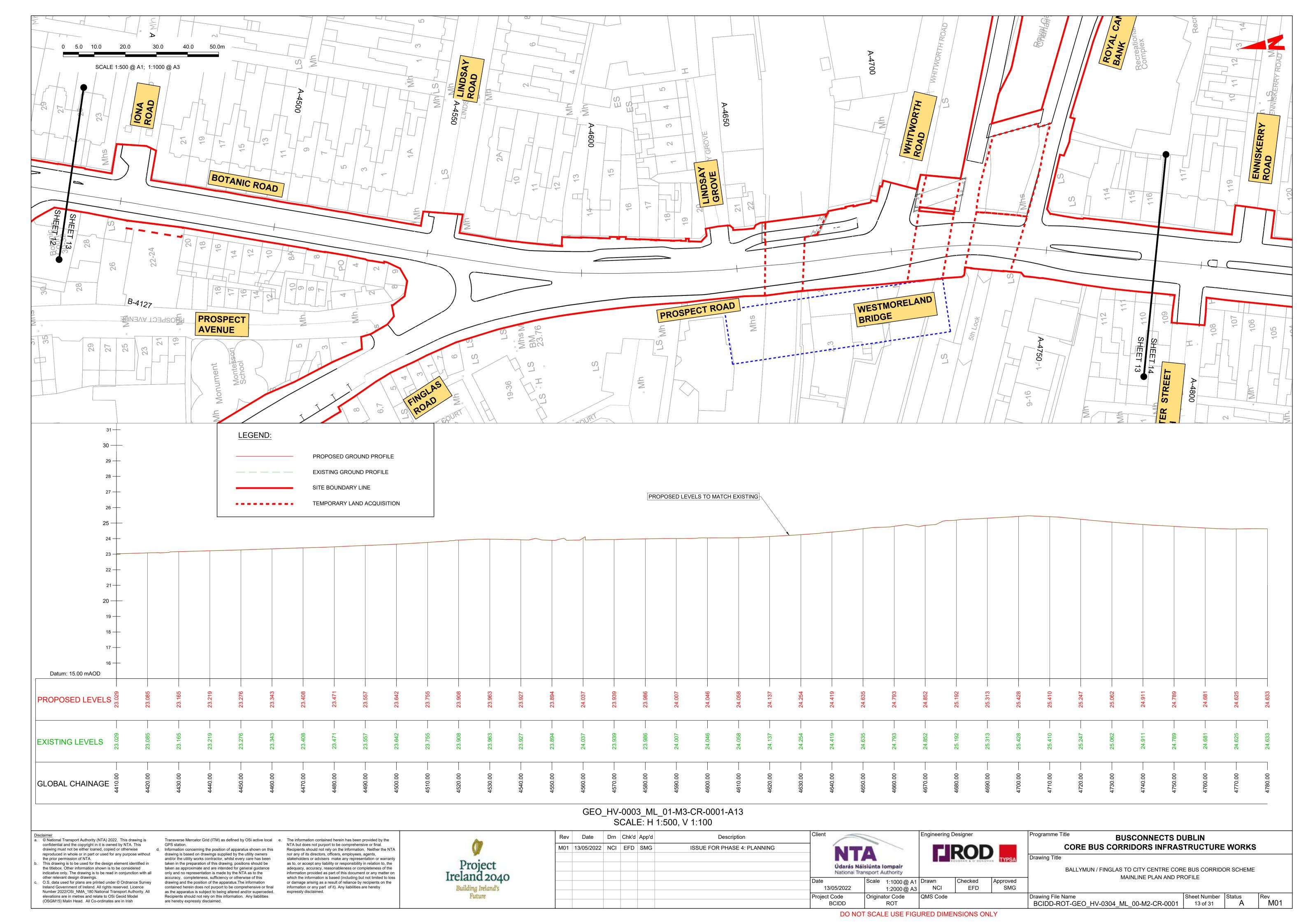


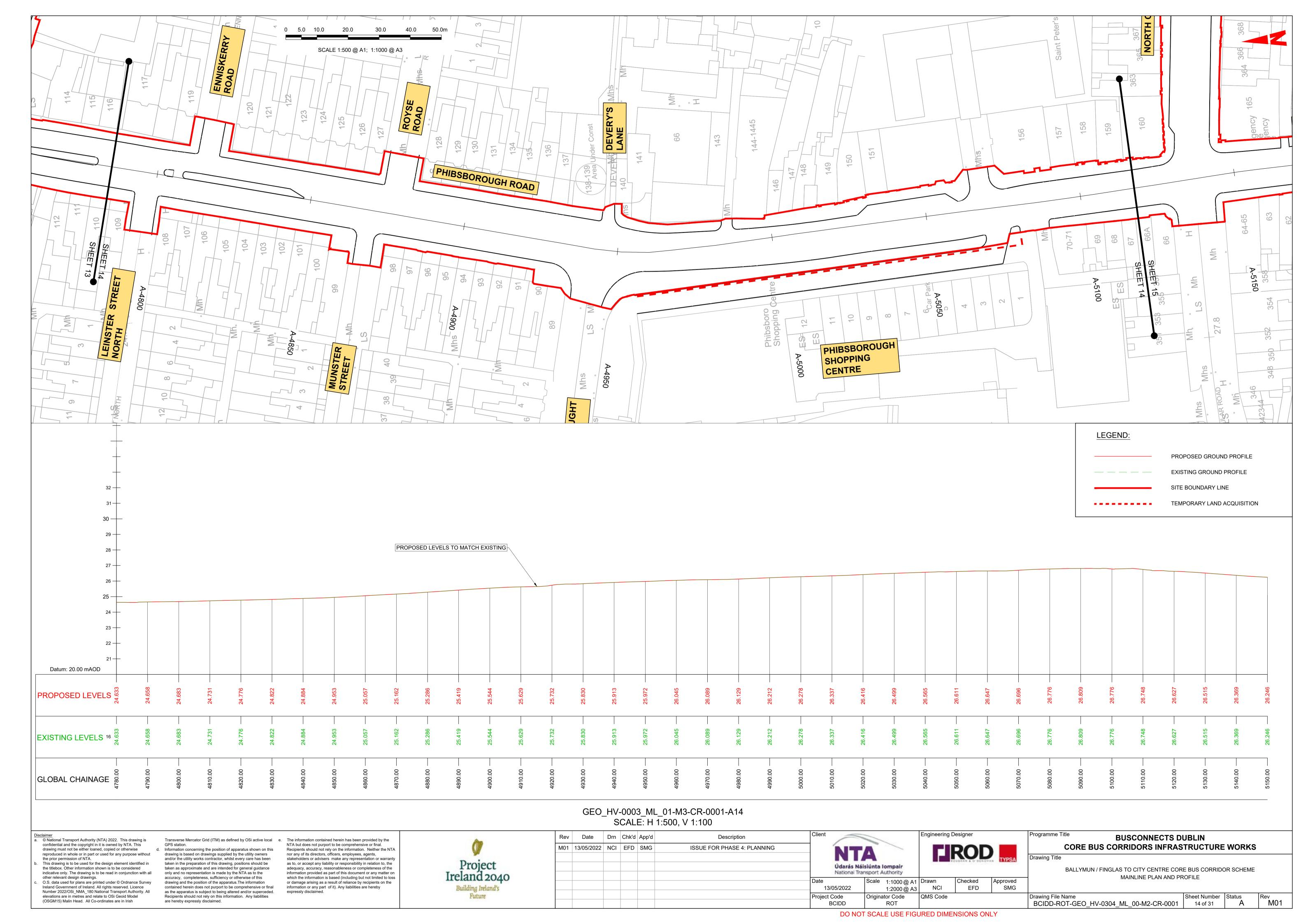


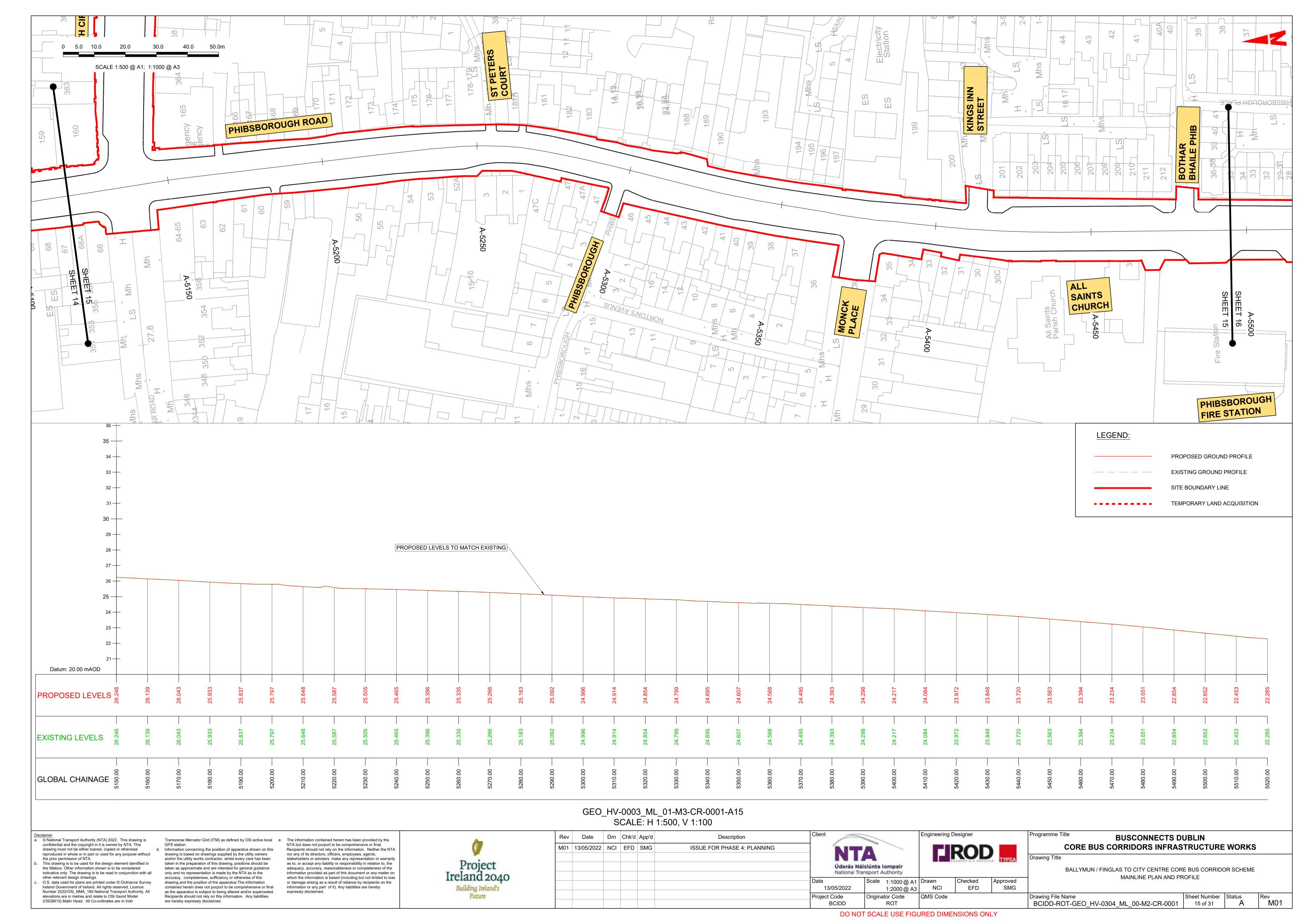


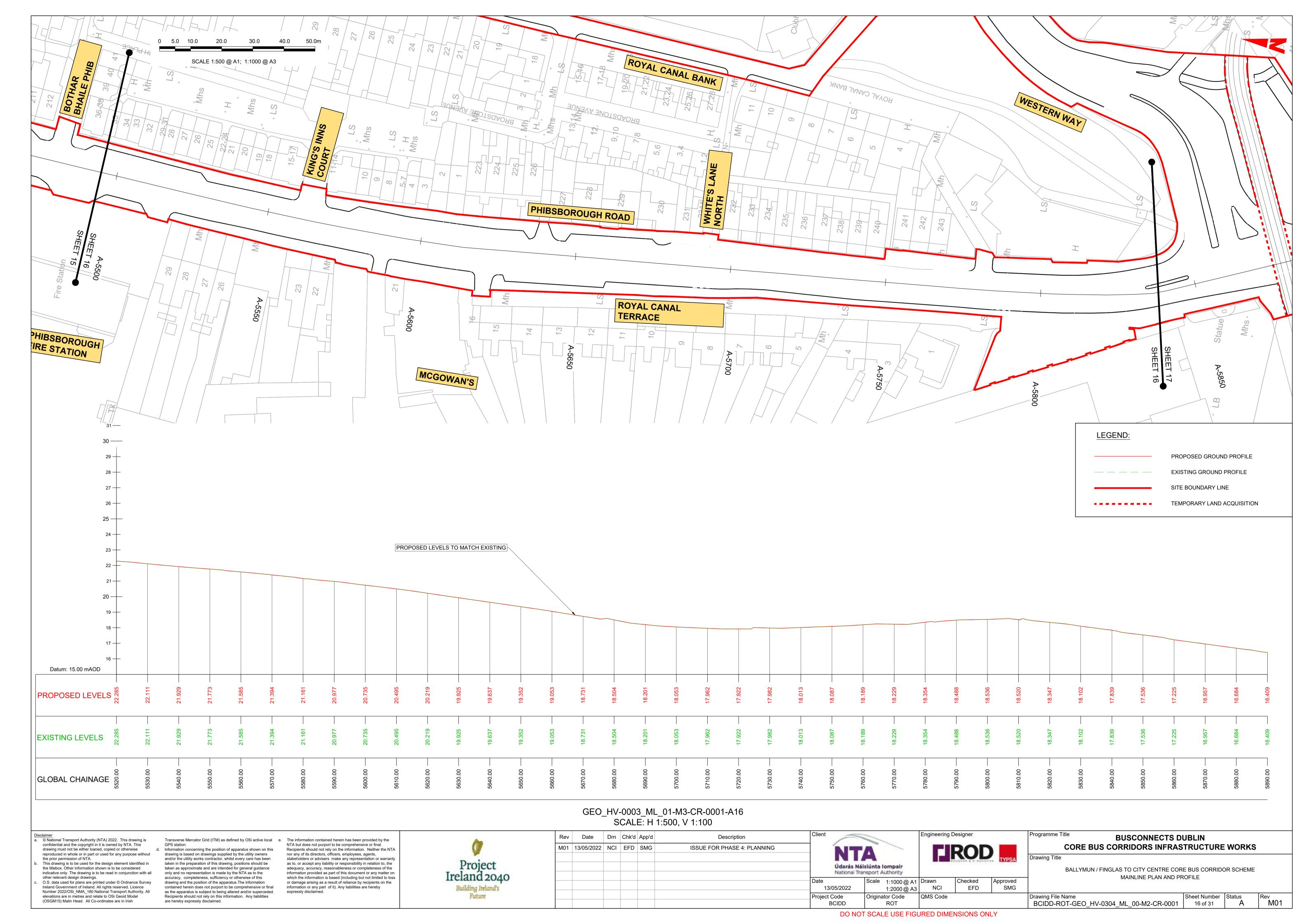


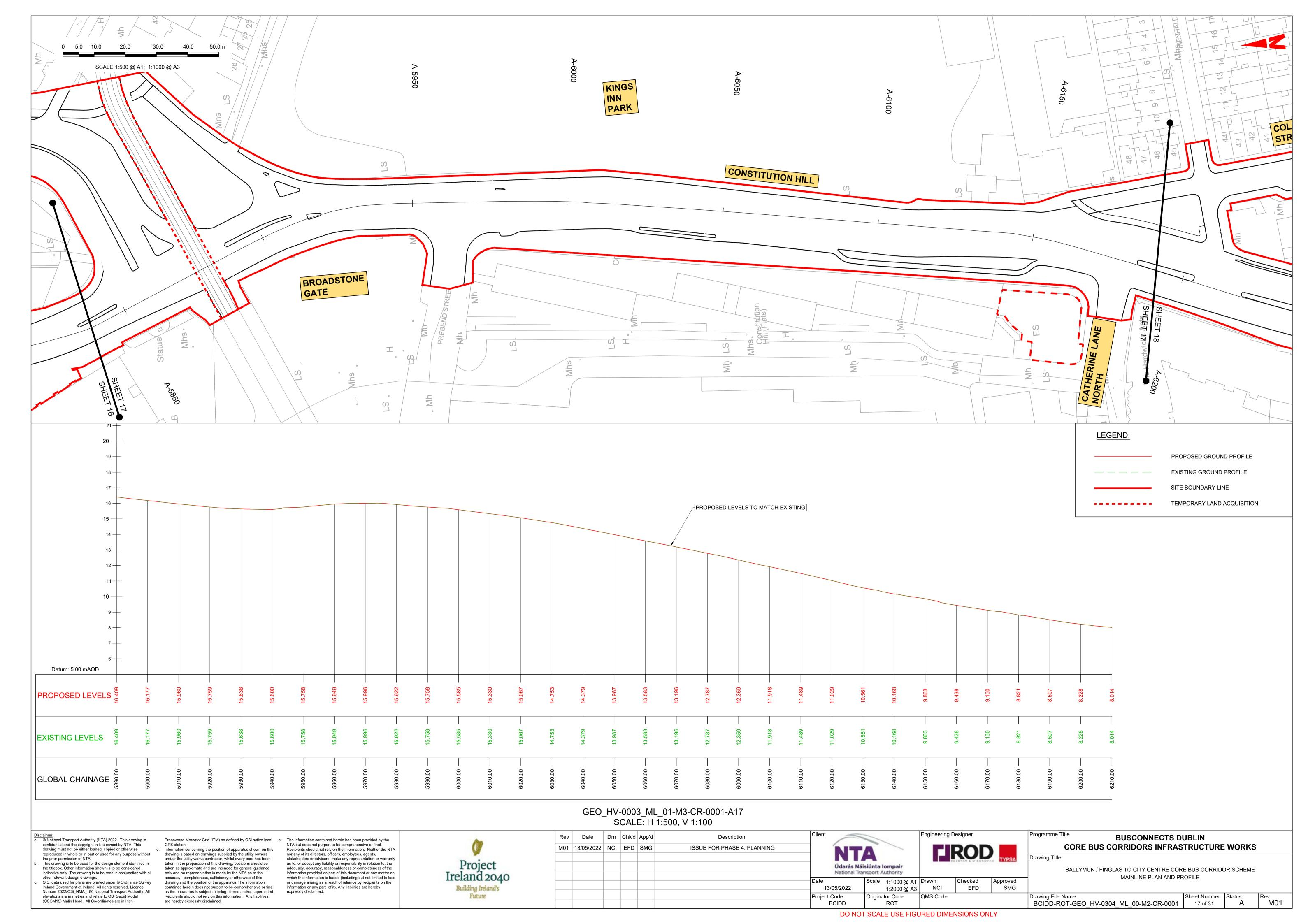


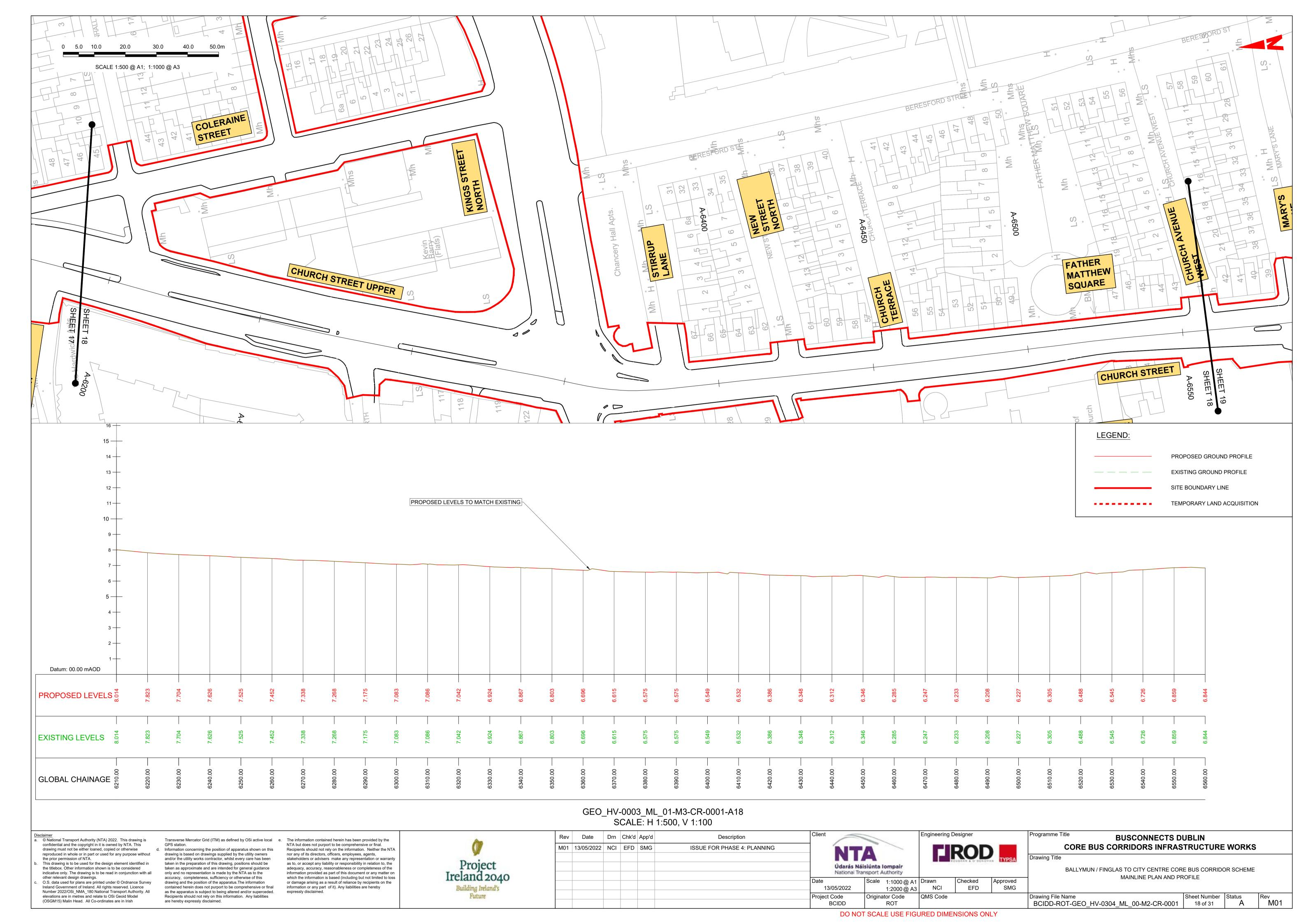


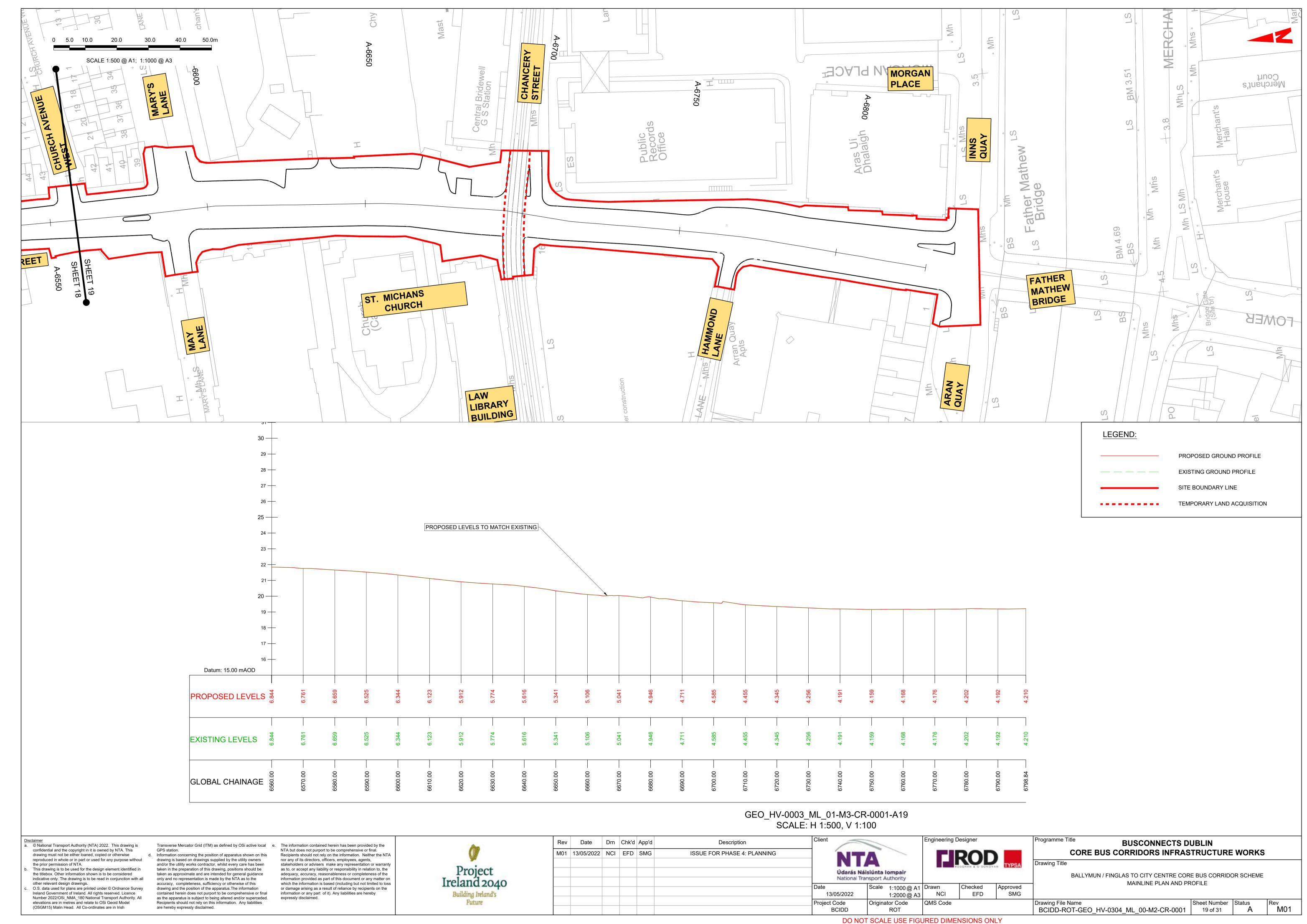


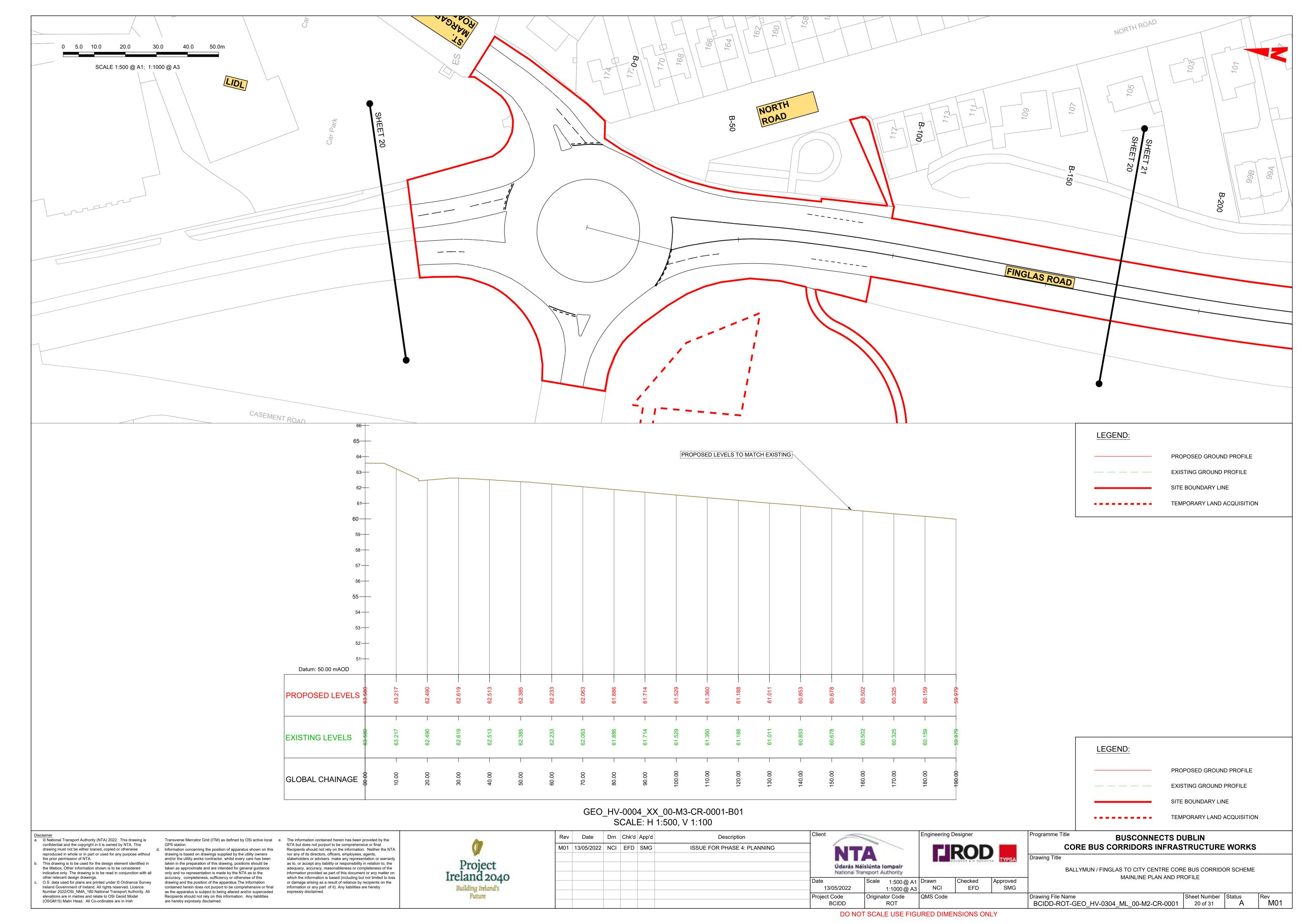


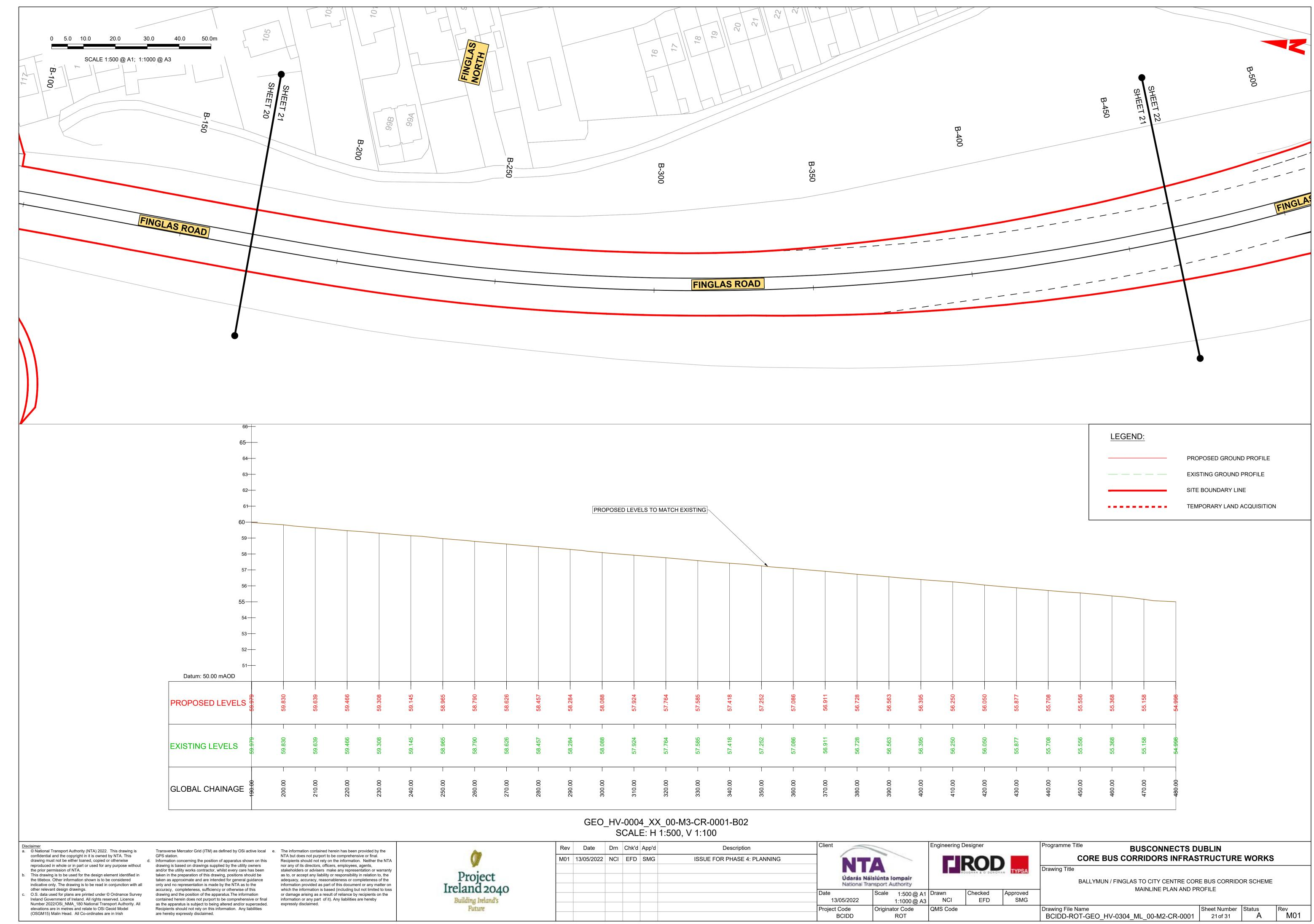


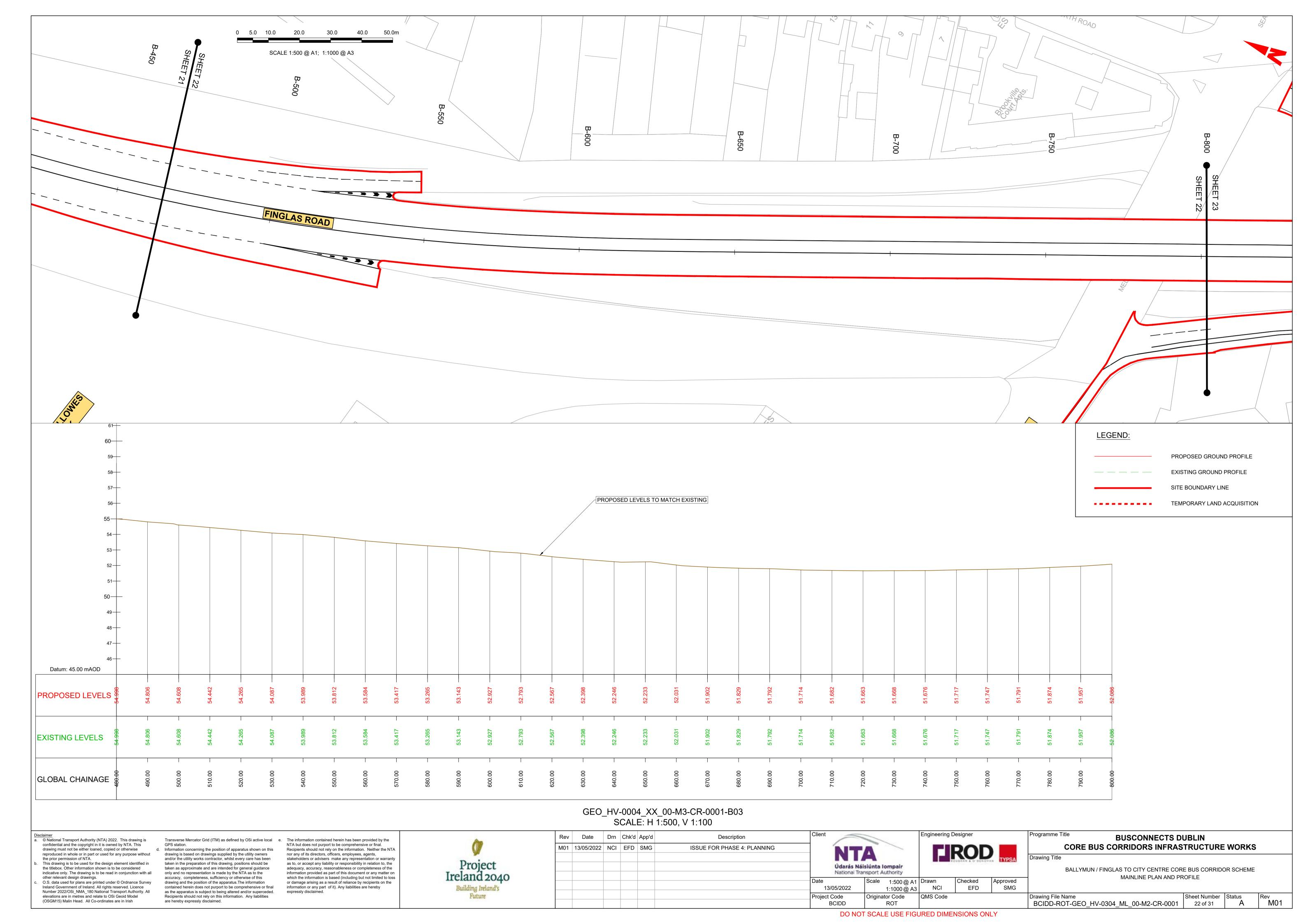


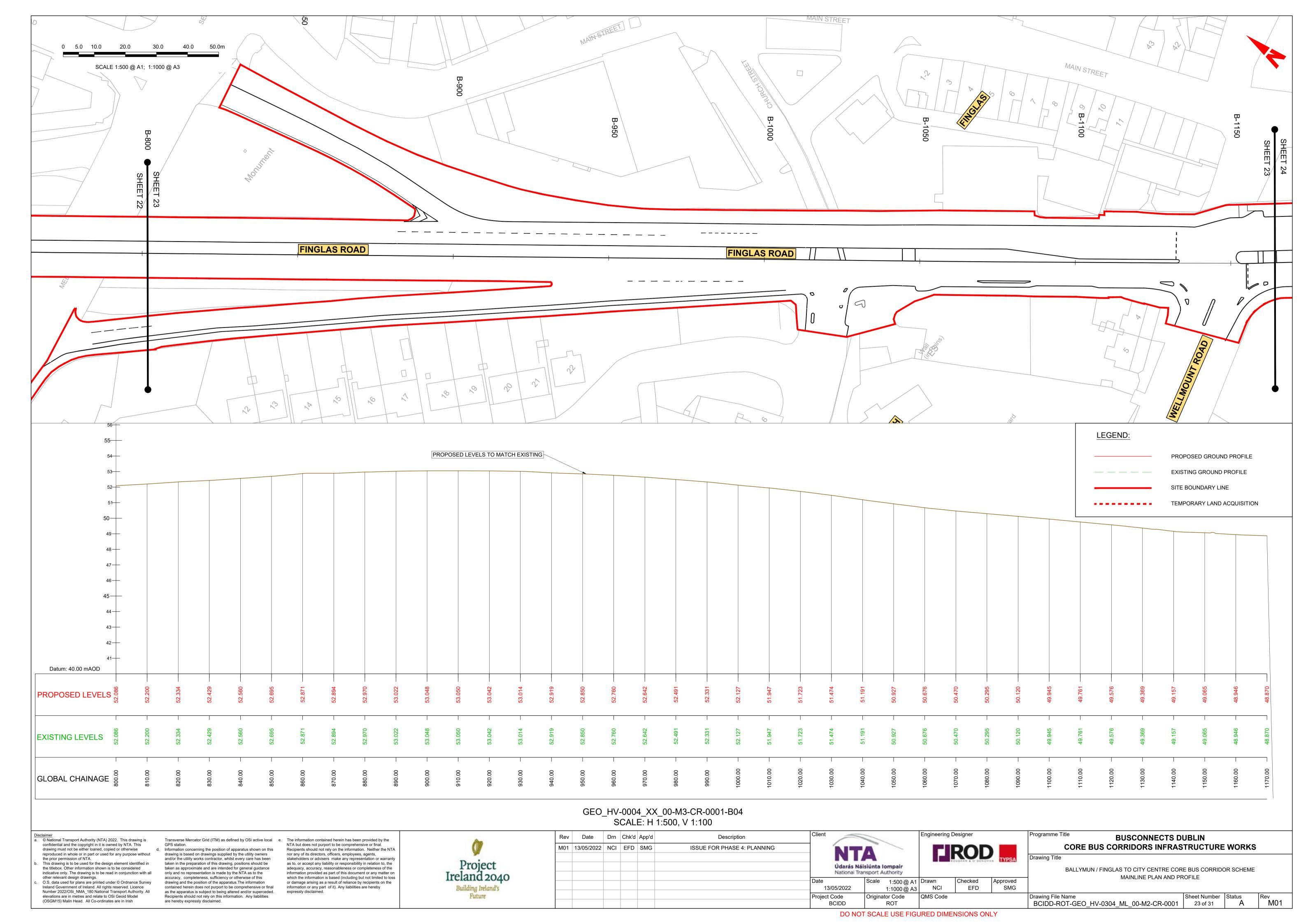


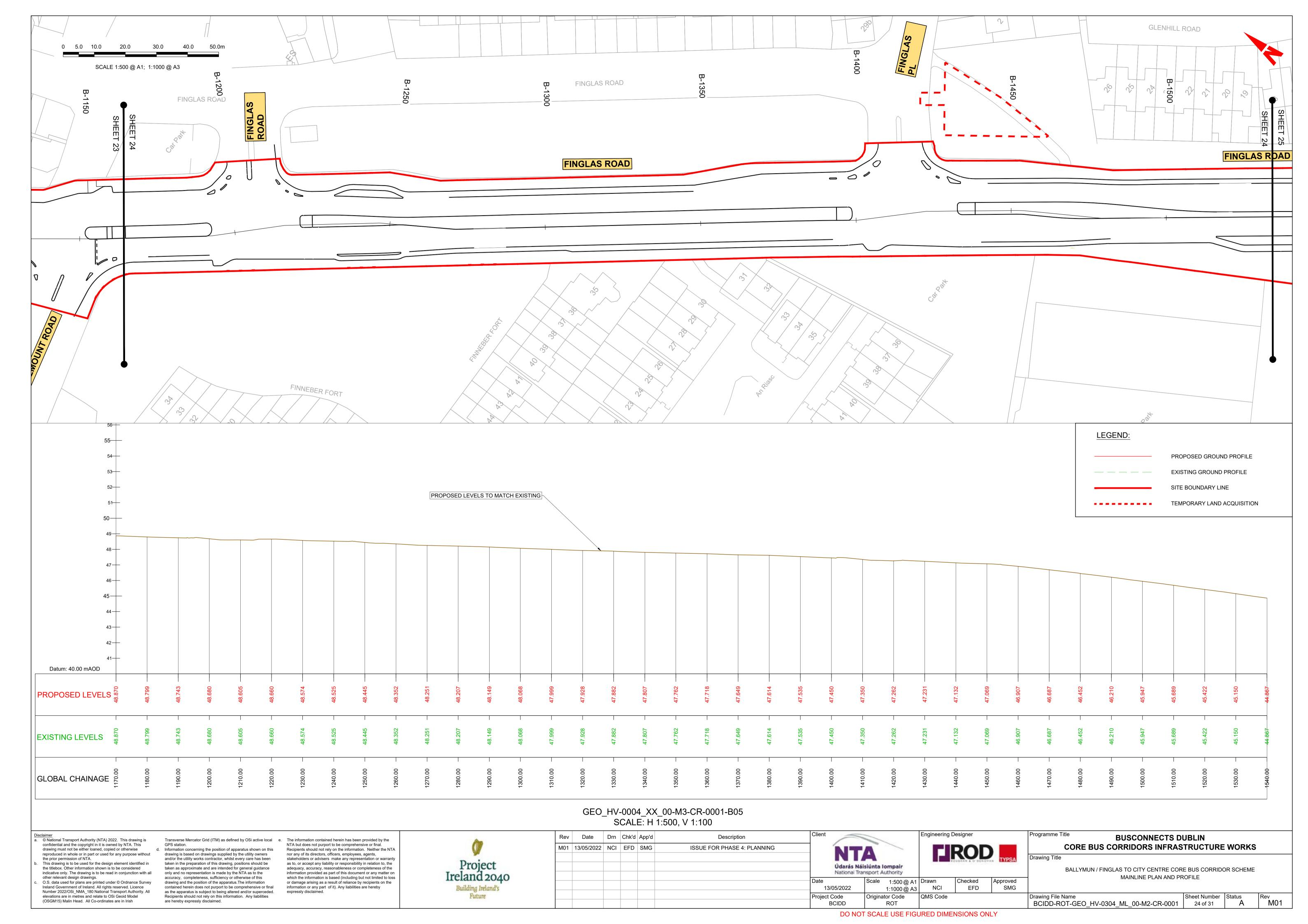


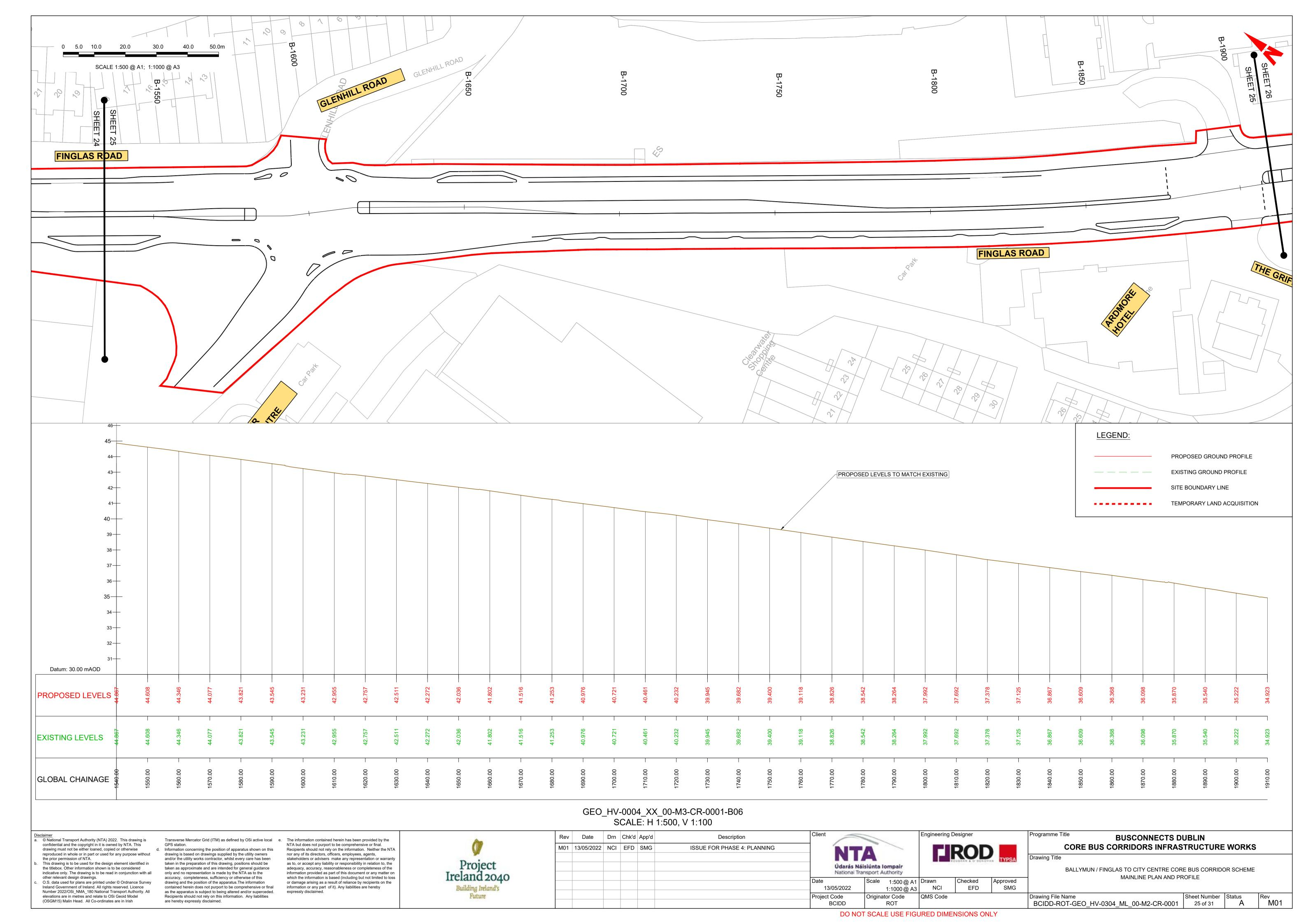


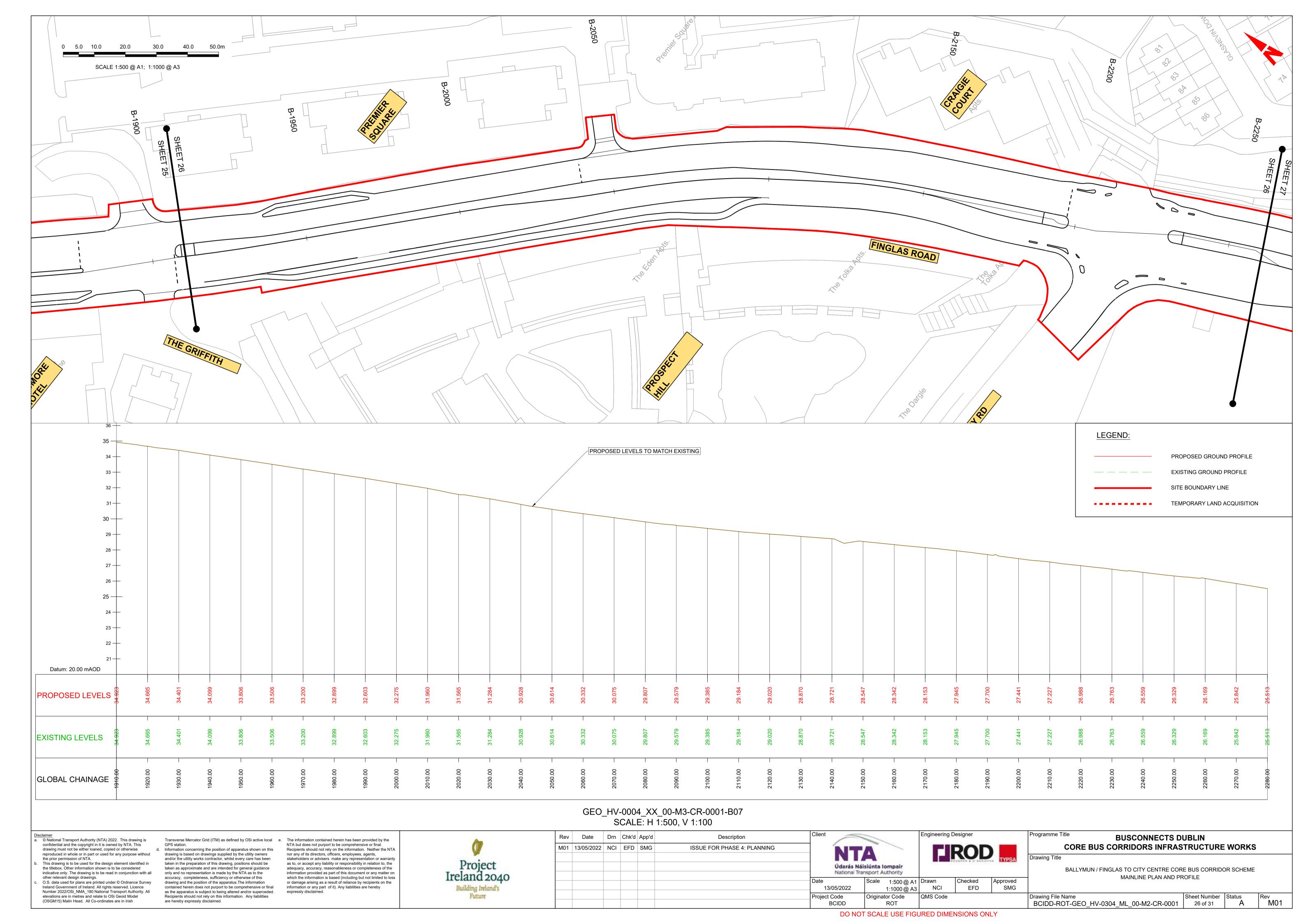


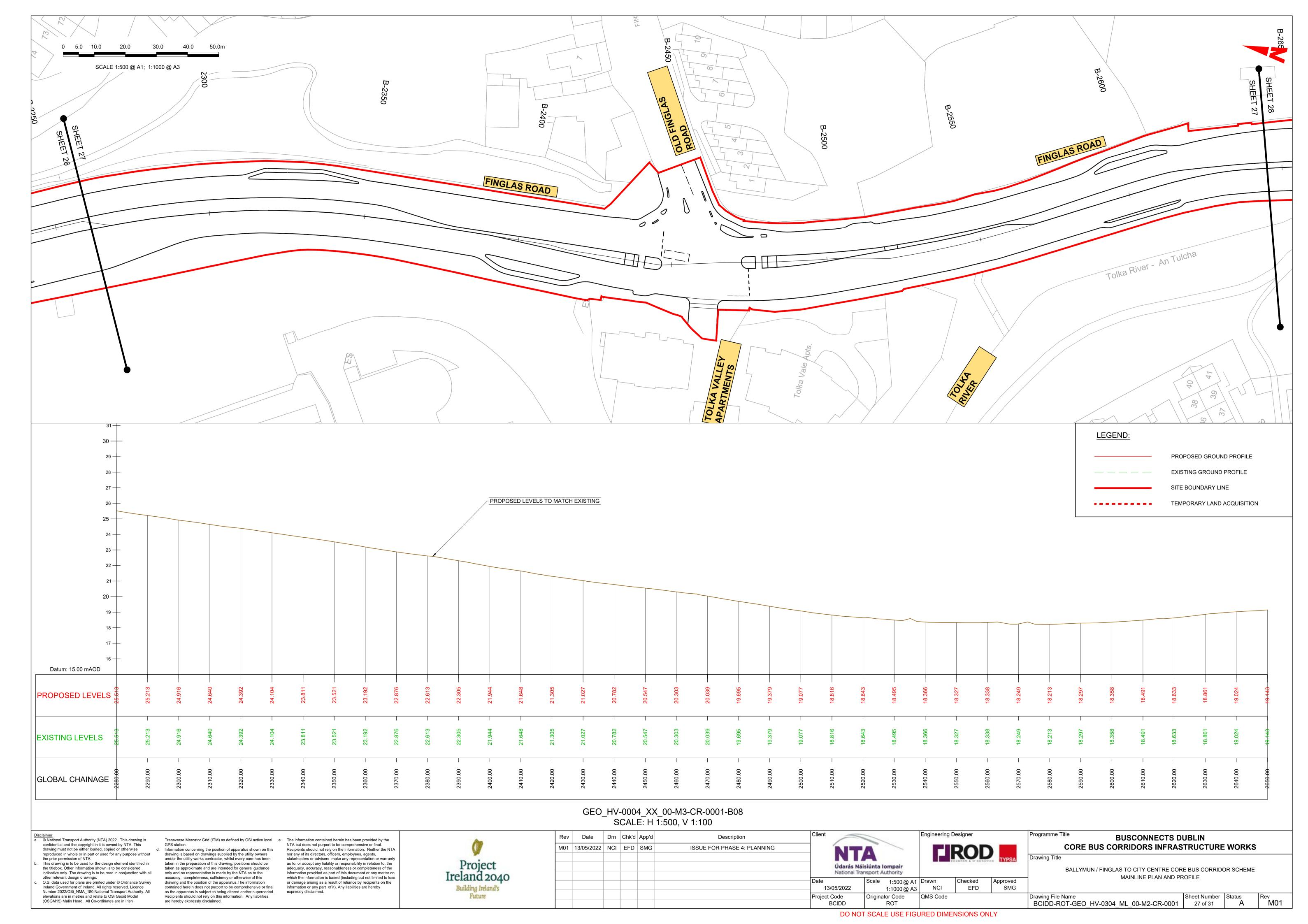


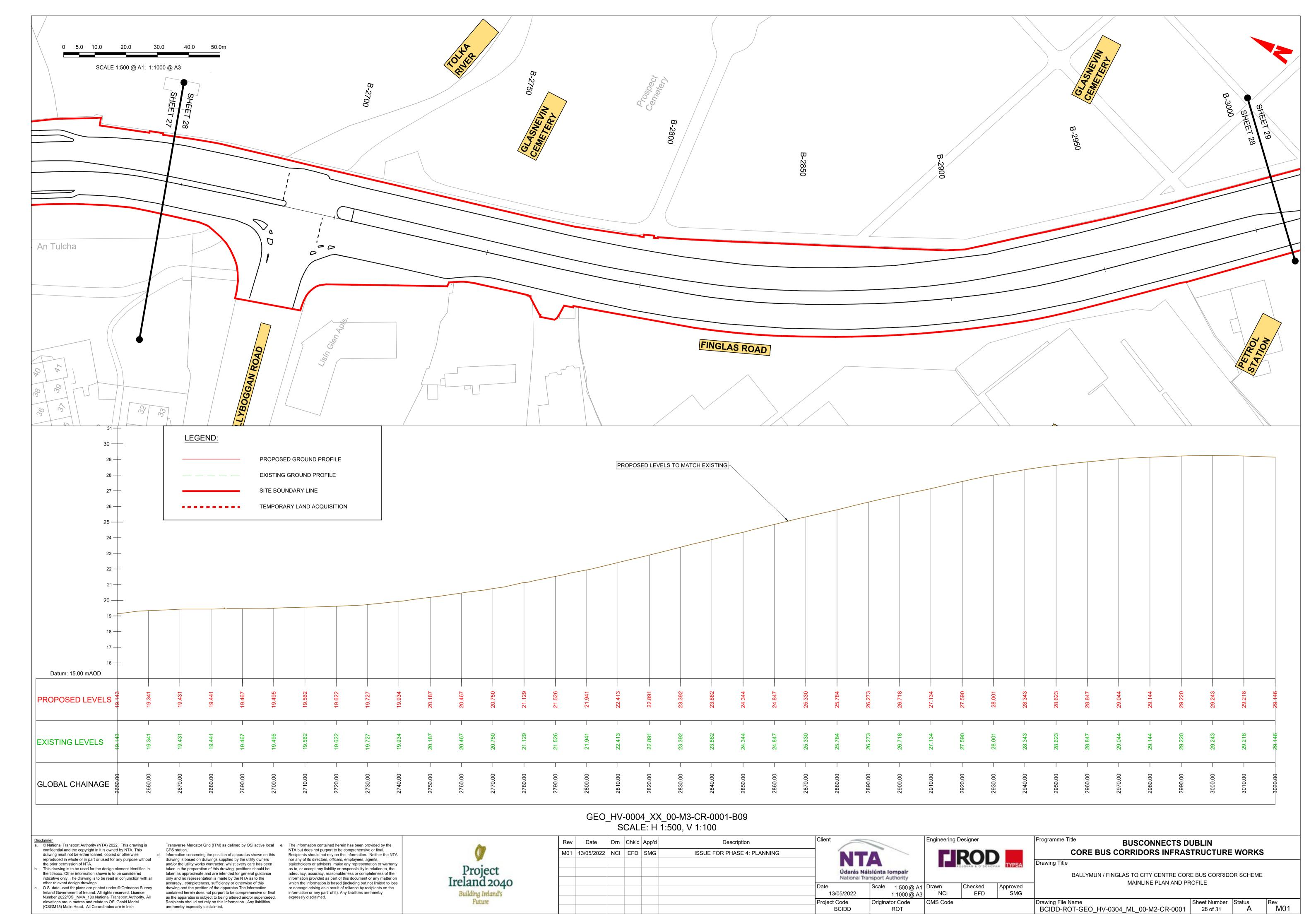


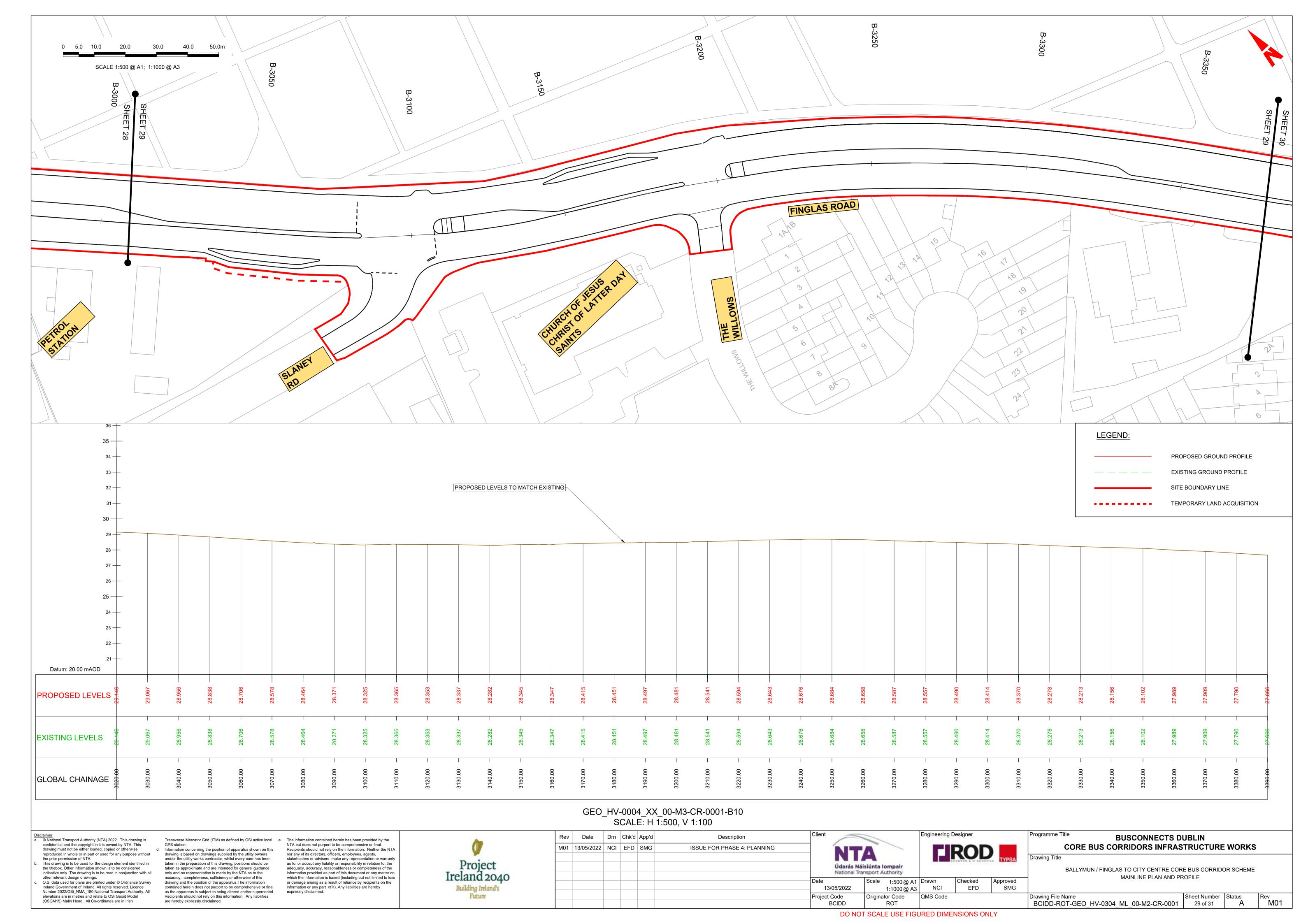


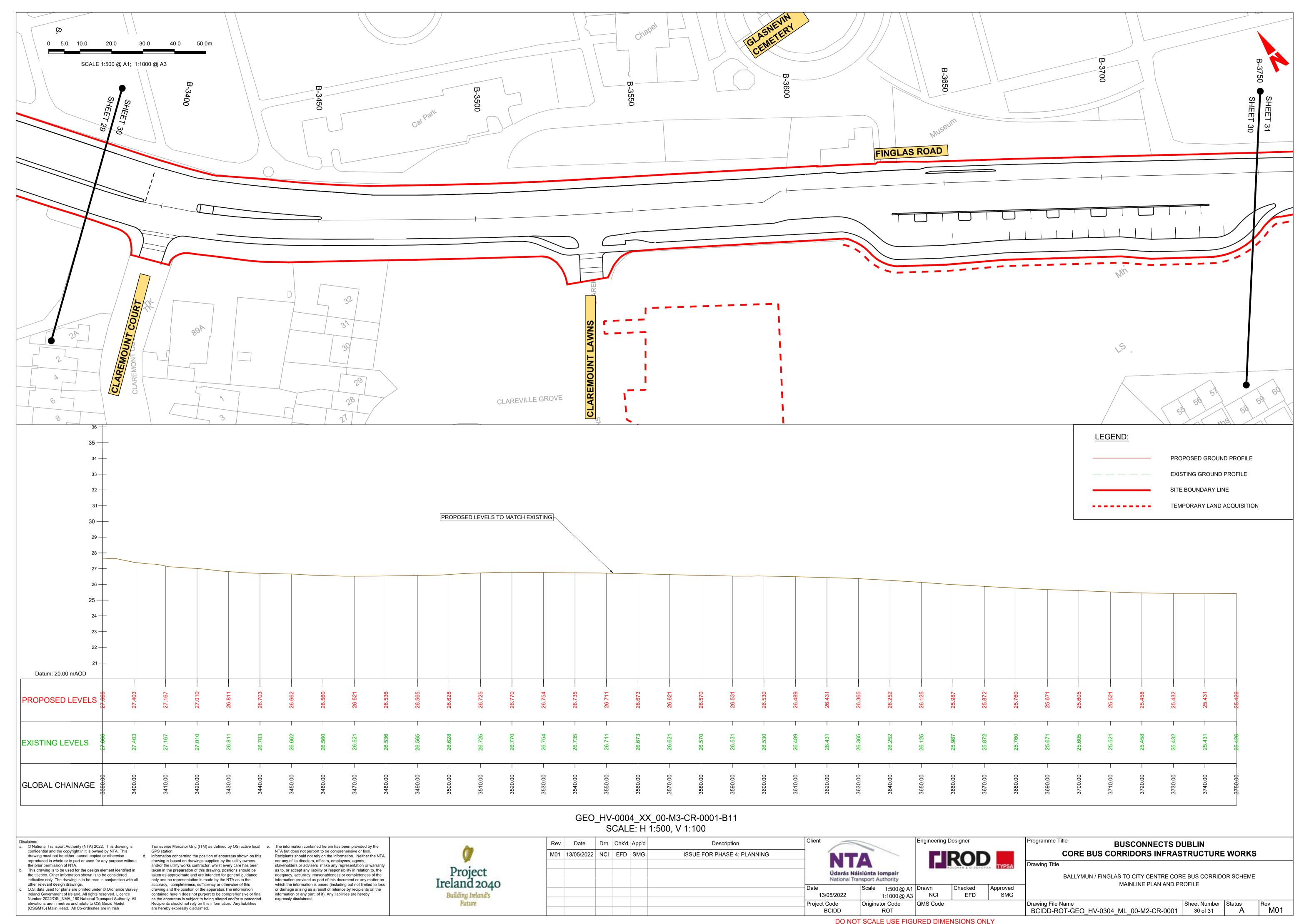


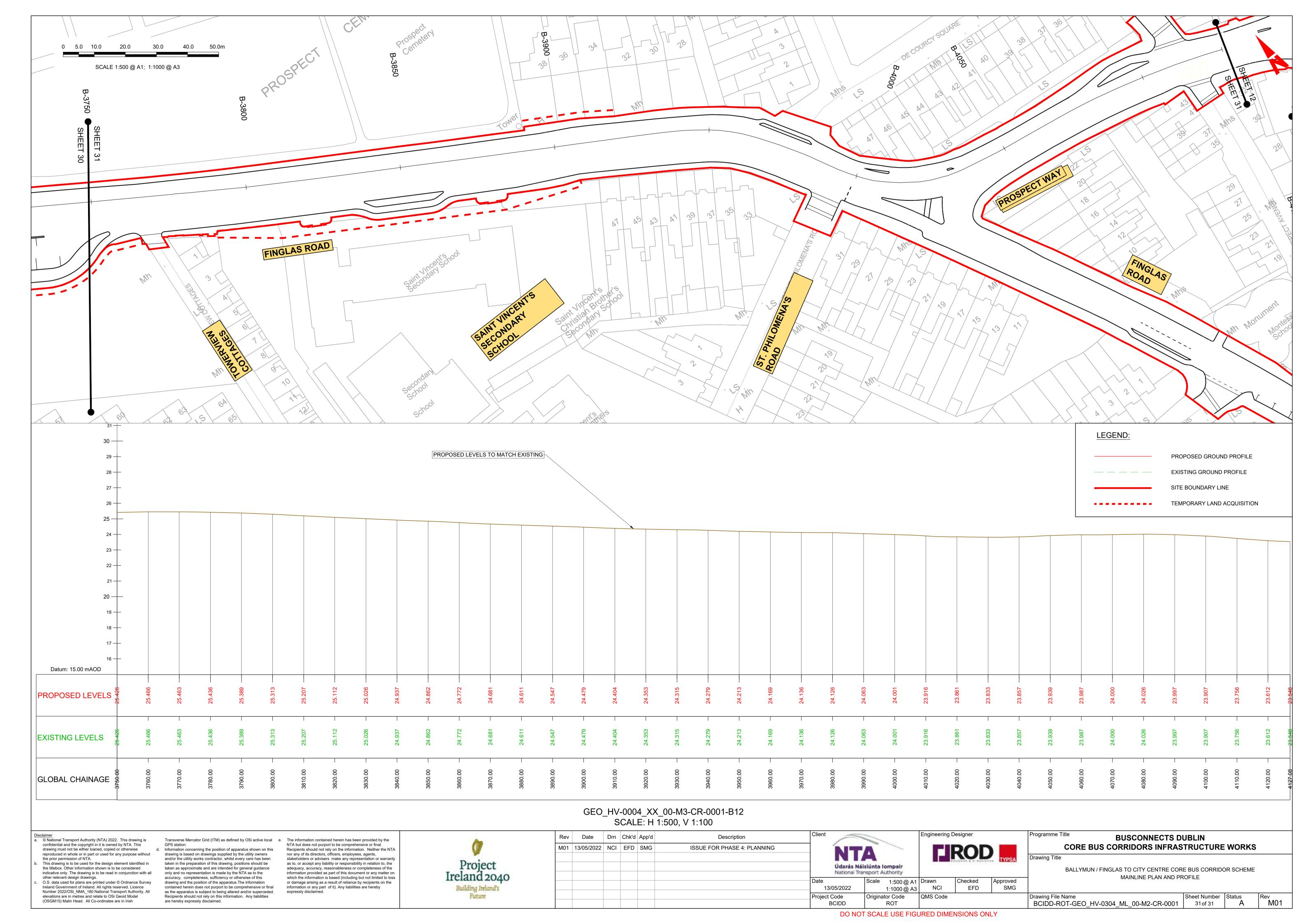


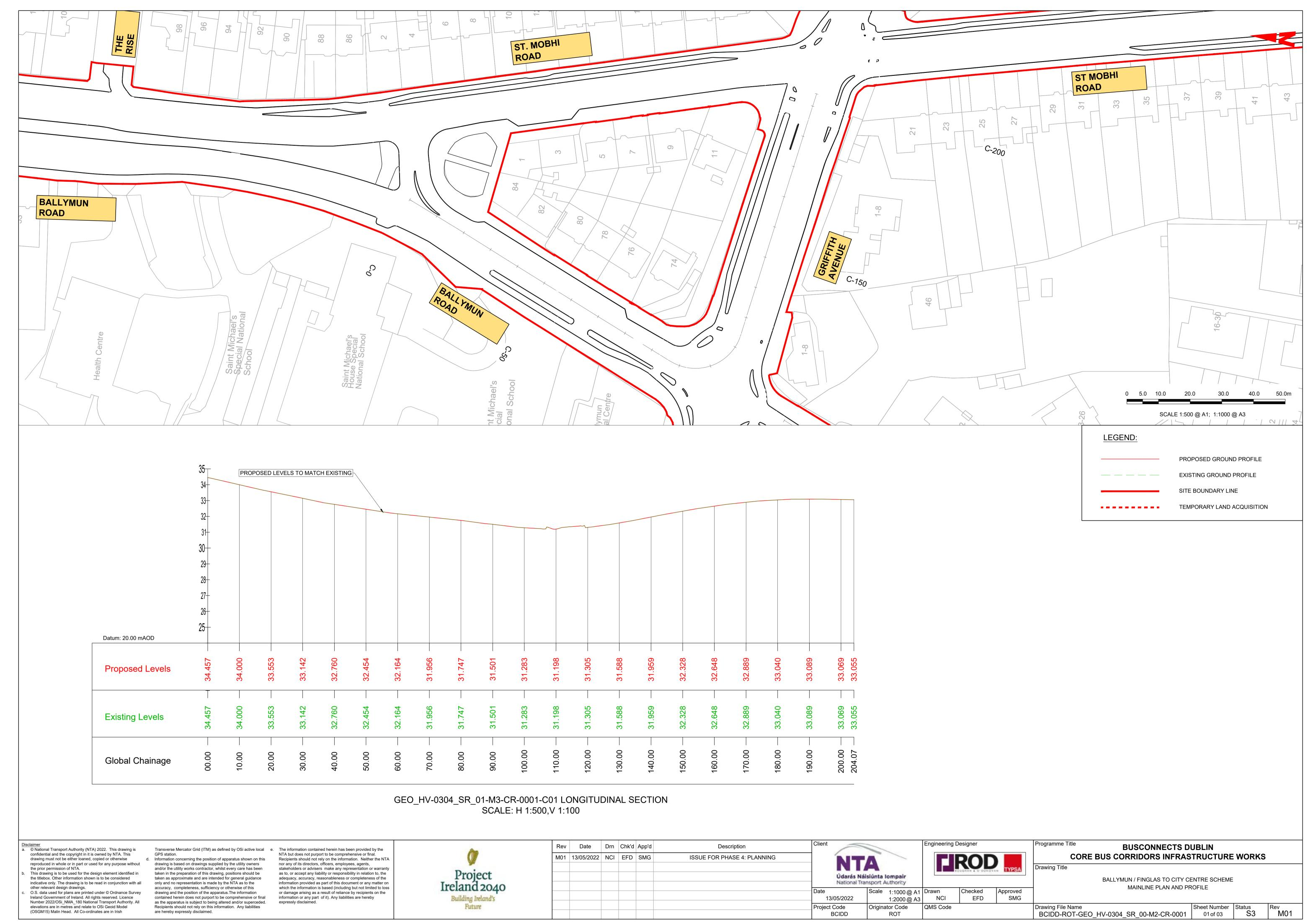


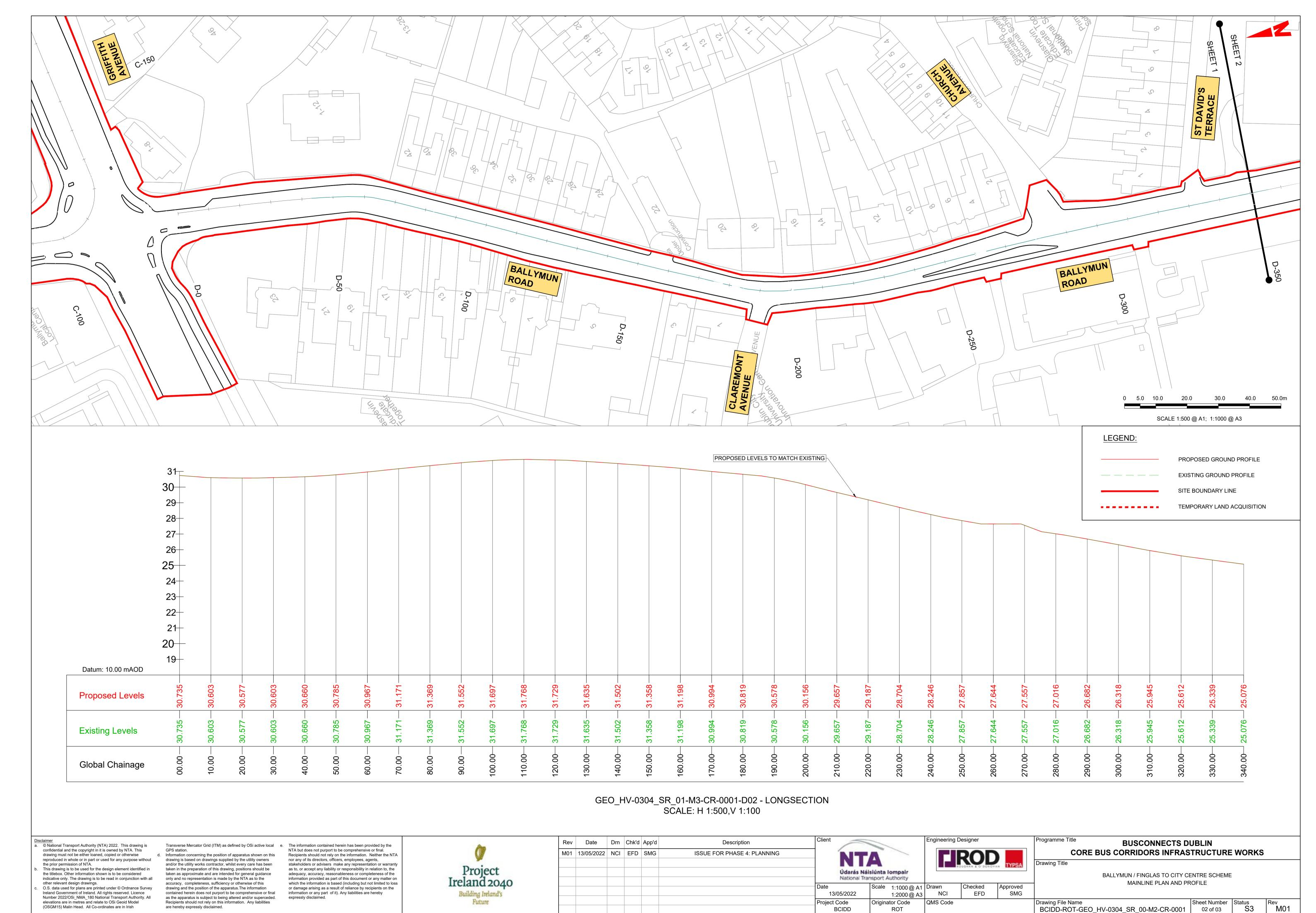












DO NOT SCALE USE FIGURED DIMENSIONS ONLY

